# **Document General**

# Subdivision Agreement

# Between

Angeline Street Investment Inc.

and

The Corporation of the City of Kawartha Lakes

16T-12502

Dated as of \_\_\_\_\_



# CITY OF KAWARTHA LAKES

# SUBDIVISION AGREEMENT

THIS AGREEMENT made in triplicate thisday of, 2017.
BETWEEN:
Angeline Street Investments Inc.
Hereinafter called the "OWNER"
OF THE FIRST PART
and
THE CORPORATION OF THE CITY OF KAWARTHA LAKES
Hereinafter called the "CITY"
OF THE SECOND PART
WHEREAS Council has granted Draft Plan Approval with Conditions (File No.16T-12502 – D05-18-106) for the proposed subdivision, and whereas Council has authorized the execution of this Agreement, which requires that the Owner shall satisfy all the requirements financial and otherwise of the City. This Agreement is entered into to set out the terms and conditions which must be met in consideration of the City and appropriate agencies advising the City that the conditions have been met.
AND WHEREAS the Land affected by this Agreement is legally described as Part of Lot 24, Concession 5, Geographic Township of Ops, Former Town of Lindsay, now City of Kawartha Lakes., as shown on Plan 57M, City of Kawartha Lakes. More particularly, the Land is described as Lots 1 to 64, both inclusive, Blocks 65 and 66 for Open Space and Blocks 67, 68 and 69 for 0.3m reserves, as shown on Plan 57M, City of Kawartha Lakes.
AND WHEREAS the Owner has applied to the City pursuant to Subsection 51(26) of the <i>Planning Act</i> for an Agreement to provide the implementation of the

draft plan conditions for File No. 16T-12502 as required by the City and the City

has agreed to allow the registration of the Draft Plan of Subdivision for the above-mentioned Land.

AND WHEREAS the City has agreed that the Owner may construct and install certain Public Services, hereinafter referred to as the "Public Services", to serve the Land to be serviced, and shall undertake to make such financial arrangements with the City for the installation and construction of the said Public Services as are hereinafter provided and to enter into this Agreement.

AND WHEREAS the Owner has entered into a Cost Sharing Agreement, dated May 12, 2015, between Dunster Investments Inc. and Angeline Street Investments Inc., for the purpose to service the ASI lands and to connect into certain sanitary and storm sewer infrastructure and facilities located in Phase 1 North of the Dunster Lands.

AND WHEREAS the Owner has agreed that servicing the above mentioned Land is dependent on the installation of Public Services on the adjacent Dunster Investments Inc. lands, to the satisfaction of the City.

AND WHEREAS the Owner is required to grant certain land referred to herein for Municipal purposes.

NOW THEREFORE THIS AGREEMENT WITNESSETH that in consideration of other good and valuable consideration and the sum of Two Dollars (\$2.00) of lawful money in Canada now paid by each of the parties hereto to each of the other parties hereto (the receipt whereof is hereby acknowledged), the parties hereto hereby covenant, promise and agree with each other as follows:

# 1. PUBLIC SERVICES

#### a) SERVICING

(i) The Owner shall commence within twelve (12) months of the date of execution of this Agreement, and shall complete within forty-eight (48) months after the date of execution of this Agreement, subject to unavoidable delay, the installation of the Public Services as shown on Schedule "A-1" and as further itemized in Schedules "C" and "D" to this Agreement. All Public Services as shown on Schedules "A-1" and as further itemized in Schedules "C" and "D" shall be constructed in strict accordance with the plans and specifications approved by the Director of Engineering and Corporate Assets, or his or her designate or equivalent, hereinafter referred to as the "Director". A paper copy and electronic

copy on CD of the approved construction plans shall have been deposited with the Director prior to the execution of this Agreement by the City.

(ii) The Owner agrees to submit to the City, prior to commencing the installation of services, a construction management plan to regulate the routing of construction traffic for all phases of the development. The construction management plan will include measures to minimize construction mud on the roads as well as road cleanings at the expense of the Owner.

#### b) INSPECTION

The Owner covenants and agrees to retain a competent consulting engineer experienced in the municipal engineering field. All of the Public Services shall be installed under the supervision and inspection of the consulting engineering firm of D.G. Biddle and Associates Limited (the "Consulting Engineer"), and the Owner shall not retain the services of another engineering firm or change firms without the prior written consent of the Director. The Consulting Engineer is hereby approved by the Director and shall file in writing with the Director an undertaking with respect to the work being done under its supervision and inspection. The Consulting Engineer shall provide appropriate inspection and review of the work in order that a written final certification regarding all the Public Services may be provided. The Consulting Engineer shall be retained by the Owner until all requirements of this Agreement have been completed to the satisfaction of the Director.

The Owner shall notify the Director at least two (2) business days in advance of the commencement of any construction of Public Services. If the Owner's Consulting Engineer does not supervise the installation of the Public Services satisfactorily, the City may stop the construction.

#### c) CONTRACTORS

Any contractors employed by the Owner to complete the installation of any Public Service must be approved by the Director. Notwithstanding this, contractors engaged to grade, topsoil and sod the boulevards and those engaged to construct and pave driveway aprons prior to the assumption of the roads need not be approved by the Director subject to such work being certified by the Consulting Engineer.

The City reserves the right to employ its own contractor for any works, the cost of which is partially or completely paid for by the City, provided no such City-employed contractor shall increase the costs of such works or delay the performance of such works.

#### d) INSTALLATION

In the event that the Owner fails to complete the hereinafter mentioned Public Services within the four (4) year period outlined in Section 1.a) above, or, is in default as per Section 8, the Director may, without further notice, enter upon the said Land and proceed to supply all materials and do all necessary works in connection with the installation of said Public Services, including the repair or reconstruction of faulty work and the replacement of materials not in accordance with the specifications, and to charge the cost thereof, together with an administrative fee of 5% of the cost of such material and works, to the Owner who shall forthwith pay the same upon demand by the City. It is understood and agreed between the parties hereto that such entry upon the Land shall be as agent for the Owner and shall not be deemed, for any purposes whatsoever, as an acceptance or assumption of the said Public Services by the City.

No finished road surface shall be installed until the Director has given to the Owner written permission to proceed. All roads under construction within the Plan of Subdivision must be marked with signs provided by the Owner which clearly state that the roads are not assumed by the City. The signs will not be removed until such time as the assumption by-law is passed.

Engineering drawings showing "As-Built" information for all public services installed, in electronic AutoCAD, PDF and hard copy are required to be submitted to the City within three (3) months after the date of installation of the services. The Owner will be responsible for executing all public servicing locates, including water, sanitary and storm infrastructure, within the development until the Director receives and approves the "As-Built" drawings.

#### e) REPAIRS

If, at any time prior to the Assumption of the Public Services as outlined in Section 1.h) below, any of the Public Services fail to function, or do not function properly, or are constructed in such a manner as to cause damage or pose a threat of damage of any nature or kind whatsoever, and, in the reasonable opinion of the Director, rectification or action is required to prevent damage or hardship to persons or property, the Owner shall, upon the written instructions of the Director, do all acts and things as are required by the Director to rectify the condition.

In the event the condition as aforesaid is an emergency, or immediate rectification is required, the City may take such action and do all such acts and things as are considered necessary and advisable in the place and stead of the

Owner, and the Owner shall reimburse the City for any and all expenses incurred, whether directly or indirectly by the City, in connection with the same. It is understood and agreed between the parties hereto that any repair work carried out by the City under this clause shall not be deemed, for any purposes whatsoever, as acceptance or assumption of the said Public Services by the City.

#### f) ACCEPTANCE

When the Public Services are completed and cleaned to the satisfaction of the Consulting Engineer the Owner shall advise the Director in writing that the Public Services are completed and shall request an inspection by the City for the purposes of accepting the Public Services. The City shall carry out inspections and shall advise the Consulting Engineer of any items of work requiring further rectifications.

Prior to Acceptance, the Owner shall file with the Director the following:

- An electronic copy on a CD (AutoCad and pdf) as required and a full set of hard copy drawings showing "As-Built" information;
- ii) A letter of credit or cash deposit in the amount of 10% of the total cost of all Public Services to guarantee performance of the completed Public Services;
- iii) A statutory declaration that all accounts for material, labour and equipment employed for installation of the Public Services are paid in full;
- iv) A certificate from the Consulting Engineer, certifying that the Public Services have been constructed in conformity with this Agreement and in accordance with the plans and specifications approved by the Director subject to any variation or amendment as approved in writing by the Director or his or her Agent as the case may be, and that the rough grading of the Subdivision Land has been completed to provide the proper outlet for the major design storm, including completion of the stormwater management facility;
- v) A letter of credit or cash deposit in the amount of \$3000.00 per vacant Lot on which a dwelling has not been constructed to secure the completion of grading and landscaping on that Lot.

#### g) MAINTENANCE

The Owner COVENANTS AND AGREES to maintain and keep in a proper state of repair and operation all of the Public Services constructed, installed, or provided by the Owner for a period of one (1) year from the date of Acceptance by the City, with the exception of the top course of surface asphalt and final repairs and/or corrective measures to surface works which shall be subject to a minimum one year maintenance period.

#### h) ASSUMPTION

Upon completion of the one (1) year maintenance period set out in Section 1.g) above, the Public Services shall be eligible for Assumption by the City. Prior to submitting a request for the Assumption of the Public Services by the City, the Owner shall be required:

- i) to clean all sewers, manholes, and catchbasins to be free of road materials, building debris, and other foreign matter, and to clean such materials from the system, to provide a sewer video inspection, and to rectify any deficiencies the sewer video inspection may reveal;
- ii) to clean and remove any debris and earth deposits from all roadway pavement and the Land;
- iii) to rectify and repair all damages, settlements, or depressions to the above ground infrastructure including but not limited to curbs, water boxes, sidewalks, roadways, etc.;
- iv) to pay for the cost of installation of pavement markings;
- v) to repair grading problems associated with any lot or block within the Plan of Subdivision on which a dwelling has been completed or, in the alternative, to secure such remediation by way of a \$3,000.00 deposit for each Lot on which there exist any such problems;
- vi) to rectify, clean out, and repair damages to the stormwater management facilities, and to assure the City these facilities are functioning in accordance with the approved stormwater management report and engineering drawings;
- vii) to comply with and pay all outstanding work orders that the City may have concerning emergency repairs; and
- viii)to make all plant material replacements pursuant to the conditions of the maintenance period.

### i) CONDITIONS FOR ASSUMPTION OF PUBLIC SERVICES

The City COVENANTS AND AGREES that the assumption of the Public Services shall take place upon fulfillment of all of the conditions set out in Section 1.h) above to the satisfaction of the Director. In addition, the Director will be satisfied that the following have been received:

- a certificate from the Consulting Engineer stating that all stormwater management facilities as required in the stormwater management report and as shown on the engineering drawings are constructed, are operational, and are functioning;
- 2) a certificate from an Ontario Land Surveyor certifying that he or she has confirmed the areas and frontage of all lots and blocks in the

subdivision and has located or replaced all standard iron bars as shown on the registered plan, and has located or properly reestablished all block corners, the beginnings and ends of all curves including all corner roundings and all points of change in direction of streets;

- a certificate executed by the Consulting Engineer certifying that all lots and blocks within the subdivision have been graded in accordance with the overall grading plan and that there are no drainage problems for which the Owner is responsible; and
- 4) confirmation from the City that any emergency repairs that may have been completed by the City have been paid for by the Owner.

#### j) ASSUMPTION BY-LAW

Upon the satisfaction of all of the conditions as aforesaid, the Director shall submit a written report to the City Council stating that the Public Services have been constructed and installed to municipal specifications, that all accounts in connection therewith have been paid, that all financial requirements have been met or will be met on the passing of the Assumption By-law and that the Public Services are in the required condition to be assumed. When all of the requirements of this section have been fulfilled, the City shall pass an Assumption By-law for the Public Services. Upon an Assumption By-law being passed, the ownership of the Public Services shall vest in the City, and the Owner shall have no claims or rights thereto other than those accruing to it as an owner of land abutting on public highways where the Public Services were constructed or installed.

No action of the City, by way of repair to Public Services, maintenance, use of or connection to Public Services, snow removal from roadways, operation of street lighting system or any other use or action shall be construed as assumption of the affected Public Services and no ownership shall vest with the City and no assumption shall be construed until the Assumption By-law is passed by City Council.

#### k) LIABILITY

Until assumption as provided for in Section 1.j) above, the Owner on behalf of themselves, their heirs, executors, administrators, assigns and successors in title, hereby covenant to indemnify and save harmless the said City from all actions, causes of actions, suits, claims and demands whatsoever which may arise either directly or indirectly by reason of the installation of any works required under this Agreement, or the failure of the Owner to complete the contemplated installation.

The Owner shall insure against all damages or claims for damage with an insurance company satisfactory to the Manager of Financial Services. Such policy (or policies) shall be provided to the City prior to the execution of this Agreement and be issued in the joint names of the Owner and the City, and the form and content shall be subject to the approval of the Manager of Financial Services. The insurance policy shall remain in the custody of the City during the life of this Agreement. The minimum limit of such policy shall be \$5,000,000.00 all inclusive, but the City shall have the right to set higher amounts.

The insurance policy shall be in effect for the period of this Agreement; including all guaranteed maintenance periods. The premiums for the insurance policy shall be paid promptly, and the Owner shall provide proof to the Manager of Financial Services upon request that the insurance policy is in full force and effect.

The insurance policy shall not be construed as relieving the Owner from responsibility for any other or larger claims in excess of such policy, if any, for which he or she may be held responsible.

#### 2. CLEARANCE OF BUILDING LOTS

The Owner further COVENANTS AND AGREES with the City that no Building Permits will be applied for or issued for detached dwelling or buildings or structures on any of the Lots and Blocks shown on Schedule "A" attached hereto until such time as water, sewage and drainage facilities and suitable base asphalt road foundation have been installed and the Consulting Engineer certifies that such drainage facilities are operating in accordance with the conditions contained herein, in or on the roadway in front of the Lot, Lots or Blocks for which said Building Permit applies.

The City further COVENANTS AND AGREES with the Owner that no Building Permits will be issued for any Lot or Block shown on Schedule "A" attached hereto until the City has received payment of the Development Charges, as well as all other application fees applicable to such Lot or Block.

The Owner further agrees not to impose Section 11.(3) of the Building Code Act, with respect to the occupancy inspections stated herein.

#### 3. LAND FOR MUNICIPAL PURPOSES

The Owner COVENANTS AND AGREES to convey to the City free of charge and free of all encumbrances such easements and Blocks as are set out in Schedule "B" hereto for the installation and maintenance of the Public Services installed by the Owner under provisions of this Agreement and for Municipal purposes in conjunction with the Registration of the Plan of Subdivision.

- b) The Owner further COVENANTS AND AGREES not to convey, or agree to convey, any Land as shown on Schedule "A" hereto in which the City or Hydro One Networks Inc. is being conveyed an interest by way of easement, right-of-way or agreement, under the terms of this Agreement until such time as the City and Hydro One Networks Inc. have registered on title of the property through which an easement or right-of-way passes, the grant of easement or right-of-way. It is understood that no Building Permits will be issued on any Land as shown on Schedule "A" hereto until such time as the City Solicitor and Hydro One have certified that all necessary easements have been received in satisfactory form and have been registered and that the titles to such easements are free and clear of all encumbrances.
- c) The Owner and the City further AGREE that the deeds for all the said Land as shown in Schedule "B" hereto have been approved by the City Solicitor and deposited with the City Clerk prior to the execution of this Agreement.
- d) The Owner further COVENANTS AND AGREES that Land conveyed to the City for Municipal purposes will not be used for the disposal of debris obtained from the development of the Owner's Land herein developed, and the Owner further COVENANTS AND AGREES to restrain all others from depositing junk, debris and refuse on the Land conveyed to the City under Schedule "B" of this Agreement and further COVENANTS AND AGREES to remove any such junk, debris or refuse so deposited immediately when so directed by the City and at his own expense.
- e) The parties agree that, in the event the required easements, right-of-ways, or other Land as required pursuant to this Agreement have not been properly provided, the City, in addition to any other remedies available to it, may expropriate such easements, right-of-ways, or Land, and the costs of such expropriation shall be at the expense of the Owner.
- f) The City AGREES to complete the registration of all such easements, as well as this Agreement, within ten (10) days of the date of Registration of the Plan of Subdivision, failing which the Owner is hereby authorized to complete such registration on the City's behalf.
- g) The Owner AGREES to grant, at his expense, such further easements and right-of-ways as may be required for the installation and supply of the Public

Services, including those easements and right-of-ways which the Director may establish as necessary during construction and prior to Assumption, and any such additional easements and right-of-ways shall thereafter be deemed to have been set out in Schedule "B".

#### 4. LAND TO BE RETAINED BY THE OWNER

a) The Owner AGREES to provide the complete legal description of all land shown as "Other lands owned by the Applicant" as shown on the key map of the Draft Plan of Subdivision.

#### 5. LOT GRADING

- a) The Owner AGREES with the City that all Lots and Blocks will be graded in accordance with the Lot Grading Plan on file with the City and identified as Schedule "E", and in the manner described in Schedule "C" hereto and topsoil will be replaced in accordance with Section 16 of this Agreement hereof and further that prior to the placing of topsoil on any of the Land herein the Owner will arrange for an inspection of and receive the approval of the lot grading by the Consulting Engineer.
- b) The Owner AGREES to place in the deed, transfer or conveyance for every Lot and Block a restrictive covenant in favour of the remaining land affected by this Agreement that the purchaser or transferee will not alter the drainage on the land in any way as to adversely affect the drainage pattern established by the Lot Grading Plan as amended and approved by the City. That restrictive covenant shall run with the land and shall state that the Owner will not do, or cause to be done, any activity that alters the drainage on the land including, but not limited to, constructing a building or structure without the approval of the City's Engineering and Corporate Assets Department, placing fill, planting trees, or landscaping.
- c) The Owner AGREES that Schedule "E", Plan of Lot Grading, will only be altered or amended to resolve unusual or unforeseen circumstances giving rise to hardship and only after having received the written approval of the Director; and that he or she shall maintain such grading in accordance with the Lot Grading Plan or the Lot Grading Plan as amended except for such temporary deviations as are necessary for the purpose of constructing any building or structure which may be lawfully erected thereon. The Owner further AGREES that should any unforeseen or unusual circumstance arise which was not properly taken into account by the Owner's Consulting Engineer in the development of the Lot Grading Plan and which, in the opinion of the Director, requires the construction of additional drainage or appurtenant works, the Owner

shall construct such additional works when so directed by the Director and at the Owner's sole cost. The Owner will provide an "As-Built" Lot Grading Plan reflecting all alterations, additions, and amendments.

- d) It is AGREED that any deposit monies provided by the Owner to the City pursuant to the provisions of Subsections 1.f)(v) and/or 1.h)(v) hereof shall be in addition to all other financial requirements of the Owner. Upon the subsequent and satisfactory completion of lot grading on any such Lot or Block, the deposit of \$3,000 applicable to said Lot or Block shall be refunded by the City to the Owner. In the event that the lot grading has not been undertaken on a Lot or Block on which construction of a dwelling has been completed, the City shall be entitled, in its absolute discretion, albeit only after having first afforded the Owner an opportunity to undertake and complete the grading, to apply the deposit monies to complete the grading on said Lot or Block.
- e) The Owner and City AGREE that no Building Permit will be issued for any Lot unless a site and grading plan has been submitted in conjunction with the corresponding Building Permit application. The site and grading plan shall show:
  - i) the dimensioned property limits of the Lot or Block;
  - ii) the proposed location of the dwelling and/or detached accessory buildings and/or structures to be located on the Lot or Block;
  - the proposed lowest basement floor elevation and proposed lowest opening and proposed finished floor grades of the dwelling;
  - iv) the proposed finished Lot or Block grades;
  - v) the existing and proposed lot grades for each of the corners of the Lot or Block and intermediate points of grade change; and
  - vi) the finished road grades adjacent to the Lot or Block.

Such site and grading plans shall have been approved by the Consulting Engineer, and shall contain a certificate by the Consulting Engineer which shall certify the following:

- vii) that the said site and grading plan is in conformity with the approved Lot Grading Plan included in Schedule "E" of this Agreement and with the road grades as shown on the approved Plans and Specifications approved by the Director;
- viii) that the Consulting Engineer has examined the plans and drawings for the proposed dwelling to be erected on the Lot or Block; and;
- ix) that the siting of the proposed dwelling and/or detached accessory buildings and/or structures as shown on the site and grading plan

accurately reflects the proposed buildings as shown on the plans and drawings for which a Building Permit has been applied.

- f) The Owner AGREES that the services of the Consulting Engineer will be retained for the purposes of preparing an as-built Lot Grading Plan for each Lot and Block. The Owner further AGREES to have the Consulting Engineer review the as-built Lot Grading Plan and issue a Certificate in accordance with Section 5.e).
- g) The Owner of any Lot with a sewage system AGREES that it shall be his responsibility to maintain the sewage system envelope for the Lot or Block as identified on the plan, free of the deposit, disposal, or operation of any materials, structures or equipment, other than material or equipment required for the construction of the leaching bed within the sewage system envelope.
- h) The Owner AGREES that for all Lots requiring the installation of a sewage system, that notice be given prior to or at the time of application for a Building Permit, to the satisfaction of the City of Kawartha Lakes Sewage System Inspector in accordance with the Ontario Building Code made under the Building Code Act, as amended or revised from time to time.

#### 6. PAYMENT OF TAXES

- a) The Owner AGREES to pay all arrears of taxes outstanding against the property herein described before execution of this Agreement by the City.
- b) The Owner further UNDERTAKES AND AGREES to pay all taxes levied, or to be levied, on the said Land on the basis and in accordance with assessment and collector's roll entries until such time as the Land herein being developed has been assessed and entered on the collector's roll. Notwithstanding the foregoing, nothing contained herein shall prevent the Owner from appealing such taxes or exercising any other rights of appeal it may have at law.

#### 7. COMMUTATION OF LOCAL IMPROVEMENTS

The Owner AGREES to commute and pay all charges with respect to existing local improvements assessed against the property on the said Plan of Subdivision. Such payments are to be made by the Owner before the issuance of a Building Permit.

#### 8. DEFAULT

a) The Owner shall be in default of this Agreement if the Owner fails to install the Public Services in compliance with the approved drawings and within the time schedule agreed upon, or if the Owner:

- is not diligently completing the Public Services within the specified time, and/or;
- ii) neglects or abandons the Public Services prior to completion, and/or;
- iii) has caused unreasonable delays so that this Agreement is not being complied with or is carelessly executed, and/or;
- iv) is refusing to renew or complete such Public Services as may be directed as defective or unsuitable, and/or;
- v) is not constructing the Public Services in compliance with the Director's approved drawings and conditions.
- vi) otherwise defaults in its obligations set out in performance in accordance with this Agreement.
- b) In the event that the City judges the Owner to be in default as hereinbefore provided, the City shall notify the Owner of the particulars of such default by registered mail and shall specify the time within which such default shall be remedied.
- c) In the event that the Owner fails to remedy the default within the time specified, the City shall thereafter have full authority and power to stop all Public Services and if the City so elects, it may purchase such materials, tools and machinery and employ such workers or contractors as in the opinion of the Director, are necessary to complete the Public Services. The City shall be entitled to realize on its security without further notice to the Owner in order to provide funds for payment of any Public Services undertaken by the City.
- d) If the cost of any work performed by the City exceeds the realizable value of the security available to the City, then the Owner shall, within 30 days of written demand by the City, reimburse the City for such excess expenses and administrative costs. If it is not paid within 30 days of the demand, such unpaid balance shall bear interest at the rate determined by the Treasurer, and may be applied as a charge on the Land.
- e) Unless the remedy of the default is in the nature of an emergency, the notice of default provided-for above shall allow the Owner at least ten (10) business days to cure the default before the City may act on the Owner's behalf and use any remedies set out in this Section 8 or elsewhere in this Agreement.

#### 9. FINANCIAL ARRANGEMENTS

The Owner UNDERTAKES AND AGREES to the following financial arrangements with respect to the performance of the within Agreement:

- a) The Owner shall provide the City at its own expense at the time of execution of this Agreement, an irrevocable letter of credit and/or security (herein referred to as "the security") in the amount of 100% required by the City to guarantee and secure the due performance by the Owner of all of the obligations imposed upon the Owner by this Agreement and as outlined in Schedule "D", including, without limiting the generality of the foregoing, the performance of the work and development, including engineering, planning and legal expenses incurred by the City in connection with the administration and enforcement of this Agreement. The estimated cost of these works and Public Services is set out in Schedule "D" hereto.
- b) The aforesaid security shall be in a form approved by the City's Treasurer and the Owner COVENANTS AND AGREES that the said security shall be kept in full force and effect and that he or she will pay all premiums as the same come due until such time as the City accepts the said Public Services as hereinbefore provided at which time the said security shall be reduced in accordance with Section 1.f) above and returned to the Owner. The aforesaid security shall also contain the following provisions:
  - i) The security shall be for any obligations of the Owner pursuant to the provisions of this Agreement, without limitations whatsoever and shall include H.S.T.;
  - ii) Drawings on the security shall be permitted upon the City claiming default by the Owner under the terms of this Agreement, and certifying that the notice provided for under Section 8 hereof has been given, and such default shall not be limited to the actions of the Owner;
  - iii) Partial drawings on the security shall be permitted;
  - iv) If the security is in the form of a letter of credit and is not renewed at least thirty (30) days prior to the date of expiry by an irrevocable letter of renewal or replacement letter of credit in such form and on such terms acceptable to the City's Treasurer, the City may be permitted to draw on up to 100% of the letter of credit on or before the date of expiry.
- c) While at all times being subject to the discretion of the City, the calculation of the amount of any reductions on the security held pursuant to Schedule "D" to reflect the value of work already completed by the Owner shall generally be as follows:
  - i) Calculate 10% of the estimated cost of the completed works as inspected and agreed to by the City;

- ii) Add thereto the estimated value of the uncompleted work;
- iii) Add to that subtotal an allowance for contingencies (5%) and engineering and inspection (7%).
- iv) The resultant amount including H.S.T. shall be the revised amount of security required to be held pursuant to Schedule "D".
- v) At no time can the amount of security be reduced to below the actual amount required to secure the completion of the Public Services and the full payment of the required Development Charges

Provided, however, there shall be no reduction in the security unless the City has received a current statutory declaration that the completed work has been paid for in full and there are no claims outstanding or being made with respect to the Services or completed work, whether pursuant to the Construction Lien Act, R.S.O. 1990, c. C.30, as amended (the "Construction Lien Act") or otherwise.

- d) It is understood and agreed that the filing of a lien or delivery of a claim for a lien to the City Clerk under the Construction Lien Act constitutes a default under this Agreement, and upon receipt of any lien, claim or notice under the Construction Lien Act, it is agreed that the City may use the security for payment into court of any amount required by the provisions of the Construction Lien Act, providing the Owner is unable to remove the lien within twenty-one (21) business days of receiving notification.
- e) Where there has been a default by the Owner with respect to any provisions of this Agreement and the City has taken steps on its own to remedy such default, after providing the Owner with notice of such default and a reasonable opportunity to cure such default, any such steps shall be done at the expense of the Owner and, to the extent such work is not capable of being reimbursed through drawing on the letter of credit, shall be recovered as provided in Section 446 of the *Municipal Act*, 2001 R.S.O.2001 c.28, as amended.
- f) Prior to the execution of this Agreement by the City, the Owner shall have paid to the City the Engineering Fee herein provided and the City's reasonable legal expenses and planning staff expenses incurred by the City in connection with the preparation, administration and enforcement of this Agreement.

Said Engineering Fee, intended to reimburse the City for the expenses incurred by it in processing the post-draft-plan-approval development of the subdivision, shall be in the amount of 3.5% of the estimated construction value of the Public

Seres created relative to the subdivision as laid out in Schedule "D" (exclusive of H.S.T.). Inter alia, the above mentioned fee includes all services provided by the City in relation to approval of the grading on individual Lots and Blocks created by the proposal. The collection of all of the aforementioned Fees shall be in accordance with By-Law 2007-132, as amended.

g) Prior to the execution of this Agreement by the City, the Owner shall have confirmed the payment option for Development Charges in accordance with applicable By-law 2015-224, as amended or replaced from time to time, and Development Charge Deferral Policy as per Report ENG2016-027, Appendix B as per Council Resolution 2016-796.

For this Agreement for the development of the proposed subdivision, the Development Charge Deferral Program provides for the following:

- i. Deferral to Building Permit Issuance Development Charge payments in respect of development approved under an agreement are due upon building permit issuance for the development, subject to a maximum 3-year period of deferral from time of the registration of the agreement.
- ii. Deferral to Occupancy Development Charge payments in respect of each dwelling unit approved under an agreement are due upon occupancy of the dwelling unit, subject to a maximum 3-year period of deferral from the time of the registration of the agreement.

The calculation of the Development Charges payable prior to the execution of this Agreement (for 2017) is as follows:

Residential Dwelling Type	Single- detached dwellings & semi-detached dwellings	Apartments 2 bedroom and larger	Apartments bachelor & 1 bedroom	Multiple units	Total
Proposed Number of Dwelling Units	64		-		
Development Charge per Dwelling Unit for Roads and Related	\$4,906				\$313,984
Development Charge per Dwelling Unit for Water Treatment	\$2,295				\$146,880
Development Charge per Dwelling Unit for Water Distribution	\$2,781		-		\$177,984
Development Charge per Dwelling Unit for Sewage Treatment	\$1,610				\$103,040
Development Charge per Dwelling Unit for Sewage Collection	\$ NWT				

Total Development Charges Payable at Time of Subdivision Agreement	\$11,592	 	 \$741,888
7.6.00			

Development Charges for all other services are payable at the time of issuance of Building Permit, in accordance with the provisions of the Development Charges By-law then in effect.

The Owner has confirmed the option that all payments of Development Charges for 64 single family lots will be deferred to the time of building permit, in accordance with the provisions of the Development Charges By-Law then in effect.

#### 10. NOTIFICATION

a) If any notice is required to be given by the City to the Owner with respect to this Agreement, such notice shall be mailed or delivered to:

Name Angeline Street Investment Inc.

Address 15 Mayfield Crescent, Whitby, ON L1N 8P4

Thornhill, ON L4J 8S4
Attention: Sohan Kansal
Greg DeFreitas

Phone (905) 326-1616

Email gdefreitas@rogers.com

or such other address as the Owner has notified the City Clerk in writing, and any such notice mailed or delivered shall be deemed good and sufficient notice under the terms of this Agreement.

b) Prior to commencement of any construction of Public Services covered under this Agreement, the Owner shall notify the Director two (2) business days in advance, and no construction of Public Services shall be carried out without such notification.

# 11. NOTIFICATION OF SERVICES

The Owner AGREES to notify, or cause to be notified, each and every purchaser of a Lot or Block within the said Subdivision of all Public Services provided for such purchaser and where the said purchaser pays directly any portion of the cost thereof, the cost of such Public Services and the share thereof to be paid by

such purchaser, and cause such information to be fully recorded in any offer or agreement to purchase any Lot or Block entered into by any such purchaser. Each Agreement of Purchase and Sale for a Lot or Block in the said Subdivision shall include the provisions contained in the following Sections of this Agreement, namely: 5, 11, 23, 35, and Schedule 'G'.

#### 12. HYDROGEOLOGICAL REPORT

Specific requirements as applicable to the plan are to be inserted

# 13. EMERGENCY ACCESS ROUTE / WALKWAY

The Owner AGREES to identify any emergency access route or walkway on Schedule "A-1".

#### 14. CONSTRUCTION ACCESS

The Owner AGREES that all construction access to the site shall be only from Angeline Street North. The construction access route must be clearly signed to the satisfaction of the City.

#### 15. ZONING

The Owner AGREES that the Land shown on Schedule "A" hereto shall be governed by the provisions of File D06-18-125 and Zoning By-Law 2015-169, as amended which provides the following zoning:

LOT OR BLOCK	ZONE
Lots 1 to 45 and Lots 60 to 64	Residential Two Special
	Sixteen (R2-S16)
Lots 46 to 48 and Lots 51 to 59	Residential Two Special
	Thirty-Four (R2-S34)
Lots 49 and 50	Residential Two Special
	Thirty-Three (R2-S33)
Block 65 and 66	Open Space (OS)

# 16. CONSTRUCTION & SOIL USE

Notwithstanding any other requirements of this Agreement, the Owner AGREES:

a)That all streets abutting on the Land to be included in this Agreement and to be used for access during the construction of the dwellings or other buildings on the

Plan shall be kept in good and usable condition during the said construction and, if damaged, will be restored immediately and all trucks making delivery to or taking materials from the Land in the said Plan shall be adequately covered and not unreasonably loaded so as to scatter refuse, rubbish or debris on the said streets abutting. The Consulting Engineer shall prepare a written engineering appraisal of all streets abutting the Land to be developed to establish the condition of the streets prior to any construction. The appraisal shall be submitted to the City for review. The City will confirm that the appraisal shall form the basis of subsequent reassessment of the condition of the street during or after the construction period. If an objection is filed by the Owner, an independent assessment by an engineer appointed upon mutual consent of the City and the Owner shall form the basis of comparison.

- b)That all topsoil removed from the Land, shown on Schedule "A-1" attached hereto, shall be stockpiled and as each building is completed the topsoil so stockpiled shall be placed around the grounds of each building to minimum consolidated depth of 150mm and shall include all surfaces not covered by buildings, driveways or pavement.
- c) That the Owner is solely responsible for ensuring that sufficient topsoil is available for all Lots and Blocks to comply with the requirements of this Agreement.
- d) The Owner shall direct his employees, contractors, and agents to restrict construction traffic to such street and at such times as the Director directs.

# 17 REGISTERED PLAN

The Owner AGREES to supply a "mylar" copy of Registered Plan 57M-\_\_\_\_ to the Director immediately following registration.

#### 18. UTILITY COORDINATION

The Owner AGREES to coordinate the design for the installation of utility plans within the Plan of Subdivision and has produced a Composite Utility Plan (Schedule "H") to the satisfaction of the City's Engineering and Corporate Assets Department and the necessary utility authorities prior to the issuance of any Building Permits within the Plan of Subdivision. The Composite Utility Plan shall contain the plans required for the installation of primary and secondary electricity, telecommunication, street lighting, and/or gas services as available.

### 19 AGREEMENT WITH HYDRO ONE NETWORKS INC.

The Owner shall enter into an Agreement for Electrical Servicing with Hydro One Networks Inc. This Servicing Agreement will specify all the terms, conditions, and financial obligations to facilitate the extension of electrical servicing to the Land. Hydro One Networks Inc. may as part of its Electrical System Servicing Agreement, require a type of Development Charge or Systems Capital Contribution Fee towards the provision of system(s) capacities expansion outside of the Plan of Subdivision but necessary to ensure the integrity of the company's power distribution grid. The relocation of any pole and/or anchor shall be paid for by the Owner.

The Owner AGREES that a Multi-Service connection Agreement must be entered into with Hydro One that is satisfactory to Hydro One and the City. The Owner further AGREES there will be no expense or obligation to the City in the Multi-Service Connection Agreement.

The Owner AGREES to pay the City's portion of the costs to be incurred to install underground Hydro.

The City has required that all primary and secondary electrical services for the Plan of Subdivision be designed and installed underground.

The Owner and/or Builder Permit Holder AGREES to install underground electrical services and to the specifications of Hydro One Networks Inc. to install all secondary electrical services from the street to each individual residence within the Plan of Subdivision.

The Owner AGREES to provide to the City a copy of the Hydro One Networks Inc. agreement and reference plans.

#### 20. STREETSCAPE PLAN

The Owner COVENANTS AND AGREES to:

- a) install trees within the rights of way of all streets to be dedicated to the City in accordance with the approved landscape plan;
- b) provide security in an amount shown in Schedule D to the City to ensure compliance with the street tree planting requirements for this Agreement;
- c) plant trees having a minimum caliper of sixty millimeters (60mm); and
- d) coordinate the approved landscape plan with the approved utility plan.

#### 21. WINTER MAINTENANCE AND WASTE COLLECTION

- a) The Owner covenants and agrees to snowplow and sand all roads in the Plan of Subdivision until the issuance of the first final occupancy permit.
- b )The Owner and City covenant and agree that the City shall pick up the residential waste from the occupied dwelling units, in accordance with By-Law 2007-024, as amended, only after the issuance of the first final occupancy permit.

#### 22. MODEL HOME

- a) Notwithstanding the provisions of this Agreement to the contrary, prior to the registration of the final plan of subdivision the Owner may erect one (1) detached dwelling on Lot 1.
- COVENANTS The Owner AND AGREES that he his b) agent/builder/contractor will submit to the Chief Building Official of the City, a Site Plan and such other plans and drawings as the City deems necessary for the development of the Model Home area for approval of the Director, which approval must be obtained prior to the commencement of any work or construction hereunder and as a prerequisite to the issuance of the Building Permit with respect to the said Lot. Approval shall relate to the lot grading, drainage and landscaping as well as all other matters which the Owner proposes to install, construct or erect on the said Lot.
- c) The Owner COVENANTS AND AGREES to provide in accordance with the Site Plan to the satisfaction of and at no expense to the City, the following:
- i) Off-street granular parking facilities detailed in the Model Home Plan and access driveway;
- ii) Facilities for the lighting of the said Lot and the building or structure to be erected thereon;
- iii) Walls, fences, hedges, shrubs, and sod for the landscaping of the said Lot or for the protection of adjoining land;
- iv) Facilities for the construction, maintenance or improvement of water courses, ditches, and drainage works in connection with the development of the said Lot; and
- v) grading and alteration in elevation or contour of the said Lot and provision for the disposal of storm, surface and waste water from the said Lot and from any building or structure to be erected, placed or constructed on the said Lot, to the satisfaction of the Director.

- d)The Owner COVENANTS AND AGREES that he or his agent/builder/contractor will complete at its sole risk and expense the facilities and works referred to in Section 22.c) as well as those facilities and works referred to in the Site Plan.
- e)The Owner COVENANTS AND AGREES that no building or structure or erection built, constructed or erected on any Lot as a model home shall be occupied, save and except that the building may be occupied for the sole purpose of an office to promote the sale of detached dwellings in the Plan of Subdivision as described in this Agreement.

#### 23. TRILLIUM LAKELANDS DISTRICT SCHOOL BOARD

All Agreements of Purchase and Sale for all Lots and Blocks governed by this Agreement shall provide notice that pupils who reside in this Subdivision and attend public elementary and/or secondary schools may be required to be transported to schools, and that, if transportation to schools is necessary, the pupils who reside in this Subdivision will meet the school bus on roads now in existence or at another designated place convenient to the Trillium Lakelands District School Board.

#### 24. FIRE SERVICE DEPARTMENT REQUIREMENTS

- a) The Owner AGREES to provide notification to any Purchaser/Grantee that no burning of brush or construction debris will be permitted without the prior written approval of the Fire Service Department, and further AGREES that it will itself comply with this policy.
- b) The Owner and City AGREE that Building Permits will be restricted to provide for a fire break every six (6) Lots until external finishing, cladding, roofing and windows on each unit abutting each side Lot line has been completed, unless otherwise approved by the Fire Chief of the City.
- c) The Owner further AGREES that street signs shall be erected that are painted and clearly legible as approved by the City, fastened securely to a post at least 2.1 metres above ground level at all street intersections and maintained until permanent signs are erected. These signs shall be erected upon completion of the road base and/or curbing.

# 25. BELL CANADA REQUIREMENTS

a) Prior to the issuance of Building Permits, the Owner AGREES that Bell Canada shall confirm to the City, that satisfactory arrangements, financial and

otherwise, have been made with Bell Canada for any Bell Canada facilities serving this Plan of Subdivision which are required to be installed underground.

- b) The Owner further AGREES to grant Bell Canada any easements that may be required for telecommunication services.
- c) The Owner further AGREES that if there are any conflicts with existing Bell Canada facilities or easements, the Owner shall be responsible for rearrangements or relocation.

#### 26. ENBRIDGE GAS DISTRIBUTION REQUIREMENTS

The Owner shall grade all boulevards to final pre-topsoil subgrade prior to the installation of the gas lines, and provide the necessary field survey information required for the installation of the gas lines, all to the satisfaction of Enbridge Gas.

#### 27. ARCHAEOLOGICAL FINDS

- a) The Owner AGREES that it, or its agents, builders or contractors shall immediately cease work and notify the Ministry of Culture, Archaeology and Heritage Planning Unit, of any discovery of any archaeological resources, including but not limited to artifacts or burials, during development and housing.
- b) The Owner further AGREES that if during construction any archaeological or cultural heritage resources (including human remains) are found, that all work shall cease and the Ministry of Culture be notified and only commenced with the Ministry's concurrence.

#### 28. STORMWATER MANAGEMENT

- a) The Owner AGREES to implement the requirements incorporated in the Draft Plan Conditions attached as Schedule "F" and any reports submitted to Kawartha Region Conservation Authority and the City pertaining to:
  - pre and post development run-off flows and the intended means of conveying stormwater flow from each Lot, Block and the entire proposed Plan of Subdivision;
  - ii) the anticipated impact of the Plan of Subdivision on water quality, as it relates to fish and fish habitat once adequate protective measures have been taken;
  - the means whereby erosion and sedimentation and their effects will be minimized on the site during and after construction;
  - iv) the site soil conditions, including grain size distribution profiles;
  - v) a site grading plan.

- b) The Owner AGREES to erect and maintain all stormwater management and erosion and sedimentation control structures operating and in good repair during the construction period, in a manner satisfactory to Kawartha Region Conservation Authority and the City.
- c) Prior to the execution of this Agreement, the Owner AGREES to confirm to the City that Kawartha Lakes Region Conservation Authority has reviewed and approved the stormwater management report and plan, erosion and sedimentation plan, and final Lot Grading Plans as required under this Section.

#### 29. SEWER UPGRADES

Not Applicable.

#### 30. OTHER UPGRADES

The Owner is required to construct, entirely at their expense, the roadway and municipal services on Streets B, C and D, abutting/adjacent to the subdivision, necessary to provide access and services to the proposed subdivision.

The City agrees that the completion of the aforementioned road and servicing work is not a precondition to the Owner obtaining Building Permits from the City for the construction of the dwellings within the Subdivision and that the City shall issue Building Permits to the Owner for such dwellings notwithstanding that there may be incomplete road and servicing work at the time of any Building Permit issuance. Provided however that the Owner shall not be entitled to receive occupancy clearance from the City for any dwelling constructed as aforesaid until all requisite road and servicing work as hereinbefore contemplated is completed to the satisfaction of the City. The Owner further agrees not to impose Section 11.(3) of the Building Code Act, with respect to the occupancy inspections stated herein.

#### 31. PARKLAND CONTRIBUTION OR CASH-IN-LIEU

The Owner COVENANTS and AGREES that prior to the execution of this Agreement by the City, the Owner shall have paid to the City cash-in-lieu of the dedication of parkland equal to 5% of the appraised value of the Land. Such value shall be determined by an experienced and qualified land appraiser (CRA or AACI) as of the day before draft plan approval was given by the City or the most recent extension of such draft plan approval by the Director of Development Services or his designate. The appraisal report shall accompany the cash-in-lieu payment. The City is not required to accept the appraisal report and reserves the right to peer-review the appraisal report and negotiate the cash-in-lieu payment. Said amount is \$41,500.00 based on the appraisal of the entire draft approved plan dated March 12, 2015.

#### 32. SCHEDULES

The City and the Owner agree that the following Schedules shall form part of this Agreement:

Schedule "A" – Description of Land (attached)

Schedule "A-1" – Engineering Drawings (Complete Set & Electronic CD)

To be on file with the City of Kawartha Lakes

Schedule "B" – Land for Municipal Purposes (attached)

Schedule "B-1" – Plan of Easements

Schedule "C" — Specifications and Standards (attached)

Schedule "D" — Summary of Estimated Costs (attached)

Schedule "E" – Lot Grading Plan (on file with City)

Schedule "F" — Conditions of Draft Plan Approval (attached)

Schedule "G" — Special Warnings and Notices (attached)

Schedule "H" — Composite Utility Plan (on file with the City)

# 33. LOCAL SERVICE AND LOCAL CONNECTION CHARGE WHERE MUNICIPAL URBAN SERVICES EXIST

The Owner acknowledges and confirms that all charges, payments, works to be constructed or installed, studies to be carried out and all other obligations contained in this Agreement or the cost thereof are characterized as:

- a) local services installed at the expense of the Owner within the Plan of Subdivision as a condition of the approval under Section 51 of the Planning Act;
- b) local connections to watermains, sanitary sewers and storm drainage facilities installed at the expense of the Owner; and are not related to development within the meaning of the Development Charges Act.

#### 34. BUFFER AND FENCING REQUIREMENTS

If applicable, the Owner AGREES to install privacy and noise attenuation fencing in accordance with the requirements of Schedule "C", Section 12.

#### 35. CANADA POST REQUIREMENTS

The Owner COVENANTS AND AGREES to provide the City with evidence that satisfactory arrangements, financial and otherwise, have been made with Canada Post Corporation for the installation of Community Mail Boxes (CMBs) as required by Canada Post Corporation and in accordance with the requirements of Schedule "C" Section 14 at the time of sidewalk and/or curb installation. The Owner further covenants and agrees to notify prospective

purchasers of locations of CMBs in accordance with Schedule "G" Item 1I) and that home/business mail delivery will be provided via CMB, provided the Owner has paid for the activation and equipment installation of the CMBs.

# 36. MINISTRY OF TRANSPORTATION REQUIREMENTS Specific requirements as applicable to the plan are to be inserted.

# 37. MINISTRY OF NATURAL RESOURCES AND FORESTRY REQUIREMENTS

Specific requirements as applicable to the plan are to be inserted.

#### 38. MINISTRY OF THE ENVIRONMENT AND CLIMATE CHANGE

The Owner shall comply with all requirements of Ministry of the Environment and Climate Change (MOECC) Environmental Compliance Approval (ECA) Number 1637-AKRPSA issued April 24, 2017 as amended, for the construction of storm and sanitary sewers .

The storm and sanitary sewer outlets are approved under adjacent development MOECC ECA Number 6370-ALQP2Y.

The approved storm and sanitary sewer outlets must be constructed and certified to the satisfaction of the City in order for the Owner to connect to municipal sanitary and stormwater outlets..

#### 39. SUBORDINATION

The Owner shall be required to provide the postponement or subordination of any existing mortgage or charge holder prior to the registration of this Agreement.

#### 40. MISCELLANEOUS

- a) Every provision of this Agreement by which the Owner is obligated in any way shall be deemed to include the words "at the expense of the Owner" unless the Agreement specifies otherwise.
- b) The City and Owner AGREE that they shall perform all of their respective obligations under this Agreement in an expeditious manner, which obligations include those set out in the Schedules attached hereto.
- c) In the event that a Court determines that any provision of this Agreement, including any provisions set out in the Schedules attached to this Agreement is void or unenforceable:
- i) Such provision shall be deemed severed from the Agreement and the balance of the Agreement and its Schedules shall continue in full force and effect; and

- ii) The parties shall provide and perform such further assurances as are necessary to ensure the implementation of those provisions deemed severed.
- d) The parties agree and acknowledge that the City has the authority and jurisdiction to enter into, perform and enforce the provisions of the Agreement, including its Schedules.
- e) It is hereby agreed and declared that where in this Agreement the context or required, words in the singular include the plural, words in the plural include the singular, and words importing the masculine gender include the feminine and neutral gender.

#### 41. REGISTRATION OF AGREEMENT

- a) The Owner and the City hereby AGREE that this Agreement and the Schedules hereto shall be registered upon the title of the Land affected by this Agreement, such registration shall be at the expense of the Owner. The Owner acknowledges that the City, in addition to any other remedy it may have at law, shall also be entitled to enforce this Agreement in accordance with s. 442 of the Municipal Act, 2001.
- b) In the event that the Plan of Subdivision has not been registered within one (1) year from the date of this Agreement, the City may, at its option, on one (1) month's notice to the Owner, declare this Agreement to be null and void, whereupon the Owner declares that he or she will not register the Plan of Subdivision or make any improvements upon the Land and the proposed Plan of Subdivision until a new Agreement has been executed by the parties.

42. IT IS DECLARED AND AGREED that this Agreement and the covenants, provisions, conditions and Schedules herein contained shall inure to the benefit of and be binding upon the respective heirs, executors, administrators, successors or assigns of each of the parties hereto. "Owner" where used in this Agreement, and in addition to its accepted meaning, shall mean and include an individual, an association, a partnership, or an incorporated company, and wherever the singular is used herein, it shall be construed as including the plural.

IN WITNESS WHEREOF the Corporate Seal of the City and of the Owner is hereunto affixed under the hands of its proper officers in that behalf.

Andy Letham, MAYOR

Judy Currins, CITY CLERK

ANGELINE STREET INVESTMENTS INC.

Owner's Name:
Title:
I have the authority to bind the Corporation.

Owner's Name:
Title:

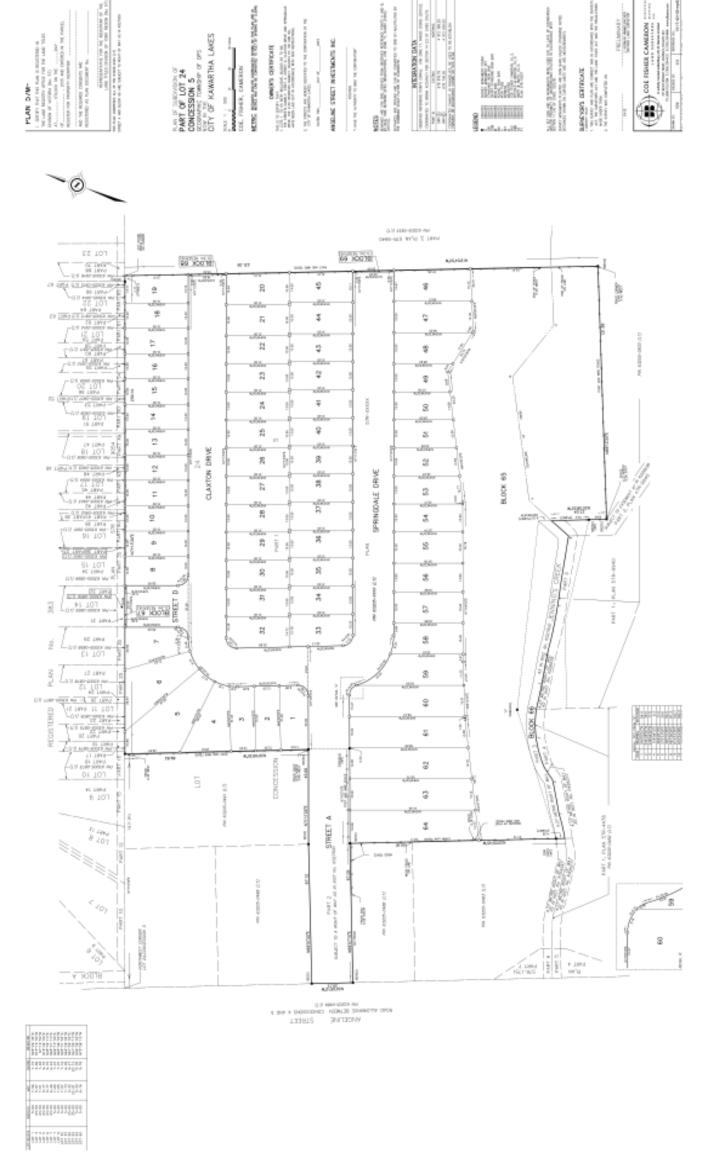
I have the authority to bind the Corporation

THE CORPORATION OF THE CITY OF KAWARTHA LAKES

#### **SCHEDULE "A"**

#### **DESCRIPTION** of the LAND

The Land affected by this Agreement is legally described as Part of Lot 24, Concession 5, Geographic Township of Ops, Former Town of Lindsay, now City of Kawartha Lakes., as shown on Plan 57M-\_\_\_\_\_, City of Kawartha Lakes. More particularly, the Land is described as Lots 1 to 64, inclusive, Blocks 65 to 66 for Open Space, and Blocks 67,68 and 69 for 0.3 metre reserves \_\_\_\_\_\_, as shown on Plan 57M-\_\_\_\_\_, City of Kawartha Lakes.



#### **SCHEDULE "A-1"**

#### **ENGINEERING DRAWINGS**

(Must include the complete drawing set in both hardcopy and digital formats)

The following drawings listed hereafter and prepared by the Engineer shall constitute part of this Agreement and <u>are on file with the City</u> and identified as forming Schedule A-1 by the signatures of the Owner and the City.

- D.G. Biddle and Associates, Project Name: Orchard Meadows on Jennings Creek, Subdivision 16T-12502, Project Number: 115123, Drawing Title: General Site Servicing Plan, Drawing No: D1 and Sheet No: 1 of 20, Prepared on November, 2015 and Revision No.2 on October, 2016.
- 2. D.G. Biddle and Associates, Project Name: Orchard Meadows on Jennings Creek, Subdivision 16T-12502, Project Number: 115123, Drawing Title: Standard Notes and References, Drawing No: R1 and Sheet No: 2 of 20 and Prepared on November, 2015 and Revision No.2 on October, 2016.
- 3. D.G. Biddle and Associates, Project Name: Orchard Meadows on Jennings Creek, Subdivision 16T-12502, Project Number: 115123, Drawing Title: Lot Grading Plan, Drawing No: LG1 and Sheet No: 3 of 20 and Prepared on November, 2015 and Revision No.2 on October, 2016.
- 4. D.G. Biddle and Associates, Project Name: Orchard Meadows on Jennings Creek, Subdivision 16T-12502, Project Number: 115123, Drawing Title: Lot Grading Plan, Drawing No: LG2 and Sheet No: 4 of 20 and Prepared on November, 2015 and Revision No.2 on October, 2016.
- 5. D.G. Biddle and Associates, Project Name: Orchard Meadows on Jennings Creek, Subdivision 16T-12502, Project Number: 115123, Drawing Title: Springdale Street, STA 1+000.000 To STA. 1+205.049, Drawing No: C1 and Sheet No: 5 of 20 and Prepared on November, 2015 and Revision No.2 on October, 2016.
- D.G. Biddle and Associates, Project Name: Orchard Meadows on Jennings Creek, Subdivision 16T-12502, Project Number: 115123, Drawing Title: Springdale Street, STA 1+000.000 To STA. 1+205.049, Drawing No: C2 and Sheet No: 6 of 20 and Prepared on November, 2015 and Revision No.2 on October, 2016.
- 7. D.G. Biddle and Associates, Project Name: Orchard Meadows on Jennings Creek, Subdivision 16T-12502, Project Number: 115123, Drawing Title: Claxton Crescent, STA 1+000.000 To STA. 1+242.731, Drawing No: C3 and Sheet No: 7 of 20 and Prepared on November, 2015 and Revision No.2 on October, 2016.
- 8. D.G. Biddle and Associates, Project Name: Orchard Meadows on Jennings Creek, Subdivision 16T-12502, Project Number: 115123, Drawing Title: Street D STA 1+000.000 To STA. 1+037.131, Drawing No:

- C4 and Sheet No: 8 of 20 and Prepared on November, 2015 and Revision No.2 on October, 2016.
- D.G. Biddle and Associates, Project Name: Orchard Meadows on Jennings Creek, Subdivision 16T-12502, Project Number: 115123, Drawing Title: Erosion and Sediment Control Plan, Drawing No: ES-1 and Sheet No: 9 of 20 and Prepared on November, 2015 and Revision No.2 on October, 2016.
- 10. D.G. Biddle and Associates, Project Name: Orchard Meadows on Jennings Creek, Subdivision 16T-12502, Project Number: 115123, Drawing Title: Storm Sewer Drainage Plan, Drawing No: D-2 and Sheet No: 10 of 20 and Prepared on November, 2015 and Revision No.2 on October, 2016.
- 11. D.G. Biddle and Associates, Project Name: Orchard Meadows on Jennings Creek, Subdivision 16T-12502, Project Number: 115123, Drawing Title: Storm Sewer Drainage Plan, Drawing No: D-3 and Sheet No: 11 of 20 and Prepared on November, 2015 and Revision No.2 on October, 2016.
- 12.D.G. Biddle and Associates, Project Name: Orchard Meadows on Jennings Creek, Subdivision 16T-12502, Project Number: 115123, Drawing Title: Utility Coordination Plan, Drawing No: UC-1 and Sheet No: 12 of 20 and Prepared on November, 2015 and Revision No.2 on October, 2016.
- 13. D.G. Biddle and Associates, Project Name: Orchard Meadows on Jennings Creek, Subdivision 16T-12502, Project Number: 115123, Drawing Title: Street Light Photometric Plan, Drawing No: SL-1 and Sheet No: 13 of 20 and Prepared on November, 2015 and Revision No.2 on October, 2016.
- 14. D.G. Biddle and Associates, Project Name: Orchard Meadows on Jennings Creek, Subdivision 16T-12502, Project Number: 115123, Drawing Title: Traffic Signage and Details Plan, Drawing No: SL-1 and Sheet No: 14 of 20 and Prepared on November, 2015 and Revision No.2 on October, 2016.
- 15.D.G. Biddle and Associates, Project Name: Orchard Meadows on Jennings Creek, Subdivision 16T-12502, Project Number: 115123, Drawing Title: Standard Drawing, Drawing No: STD-1 and Sheet No: 15 of 20 and Prepared on November, 2015 and Revision No.2 on October, 2016.
- 16. D.G. Biddle and Associates, Project Name: Orchard Meadows on Jennings Creek, Subdivision 16T-12502, Project Number: 115123, Drawing Title: Standard Drawing, Drawing No: STD-2 and Sheet No: 16 of 20 and Prepared on November, 2015 and Revision No.2 on October, 2016.
- 17.D.G. Biddle and Associates, Project Name: Orchard Meadows on Jennings Creek, Subdivision 16T-12502, Project Number: 115123, Drawing Title: Standard Drawing, Drawing No: STD-3 and Sheet No: 17 of 20 and Prepared on November, 2015 and Revision No.2 on October, 2016.
- 18.D.G. Biddle and Associates, Project Name: Orchard Meadows on Jennings Creek, Subdivision 16T-12502, Project Number: 115123, Drawing Title: Standard Drawing, Drawing No: STD-4 and Sheet No: 18 of

- 20 and Prepared on November, 2015 and Revision No.2 on October, 2016.
- 19.D.G. Biddle and Associates, Project Name: Orchard Meadows on Jennings Creek, Subdivision 16T-12502, Project Number: 115123, Drawing Title: Standard Drawing, Drawing No: STD-5 and Sheet No: 19 of 20 and Prepared on November, 2015 and Revision No.2 on October, 2016.
- 20.D.G. Biddle and Associates, Project Name: Orchard Meadows on Jennings Creek, Subdivision 16T-12502, Project Number: 115123, Drawing Title: Standard Drawing, Drawing No: STD-6 and Sheet No: 20 of 20 and Prepared on November, 2015 and Revision No.2 on October, 2016.



# **SCHEDULE "B"**

# LAND FOR MUNICIPAL PURPOSES

1.	EASEMENTS FOR GENERAL MUNICIPAL PURPOSES  The Owner shall grant at its expense and in favour of the City the following						
	easements for General Municipal Purposes: being Part, inclusive,						
	shown on Plan 57R and attached as Schedule B1.						
2.	EASEMENTS FOR UTILITY PURPOSES  The Owner shall grant such easements as may be required for utility						
	purposes to the appropriate authority.						
3.	PUBLIC HIGHWAYS						
	The streets to be constructed in this development named, , Claxton						
	Crescent, Maloney Street and Springdale Drive shall be conveyed and						
	dedicated to the City of Kawartha Lakes for public highway purposes at no						
	cost to the City and free of all liens and encumbrances.						
4.	0.3 METRE RESERVES						
	The Owner shall convey Blocks 67 to 69 both inclusive, as shown on Plan						
	57M (16T-12502) to the City for the purpose of a 0.3 m reserve.						
5.	STORMWATER MANAGEMENT FACILITIES						
	The stormwater management facility for the Plan of Subdivision 57M-						
	shall be constructed on Block 97 of Plan 57M-802						
6.	PARKLAND						
	The Owner shall convey Blocks of Plan 57M to the City for						
	parkland.						

## **SCHEDULE "C"**

## SPECIFICATIONS AND STANDARDS

#### 1. General

Public Services shall be constructed in accordance with the specifications and standards of the City of Kawartha Lakes as amended from time to time and the most recent editions of the Ontario Provincial Standard Specifications and Ontario Provincial Standard Drawings adopted as specifications and standards of the City of Kawartha Lakes.

# 2. Roadways

Roadways shall be designed in accordance with design data and criteria of the Ministry of Transportation as revised from time to time.

Roadways shall be constructed in the locations and to the widths and grades indicated within Schedules "A-1" and "E" and set out in Schedule "D" attached hereto.

- i) Excavation
- ii) Grading
- iii) Subgrade compacted to 95% standard proctor density;
- iv) 300mm minimum compacted depth of Granular "B", Type II;
- v) 150mm minimum compacted depth of crushed gravel, Granular "A";
- vi) Subdrains
- vii) Boulevards
- viii) Hot Mix Asphalt Pavement: 50 mm compacted depth of hot-mix, hot laid base course asphalt, HL-8 course mix and 40 mm compacted depth of hot-mix, hot laid base course asphalt, HL-4. The thickness of asphalt shall represent compacted depths.

The Owner shall, maintain the roadways in a usable condition for vehicular traffic until such time as the roadways have been assumed by the City. The Owner shall repair the roadway within twenty-four (24) hours of receiving notice or of his Consulting Engineer receiving notice to do so from the Director.

Immediately prior to the construction of the final gravel course and the surface treatment, the previously constructed gravel course shall be inspected by the Director and where, in the opinion of the Director, the surface has become

contaminated, the Owner shall remove all such contaminated areas and replace with acceptable material, all at no cost to the City.

## 3. Curbs and Gutters and Sidewalks

Concrete curb and gutter shall be constructed in accordance with the OPSS - 353. Curb and gutter shall be constructed on both sides of all streets. The type of curb and gutter to be installed shall be as follows:

i) Concrete barrier curb shall be constructed in accordance with OPSD 600.040 as determined by the City; and

Curb and gutter terminations shall be constructed in accordance with the OPSD 608.010.

Sidewalks shall be constructed in all locations as indicated within the site set out in Schedule "D" attached hereto and in accordance with OPSS - 351.

Ramps shall be constructed at all intersecting streets and where public walkways intersect a street.

## 4. Watermains

Watermains, including valves, valve boxes, hydrants etc. shall be installed in accordance with the Ministry of the Environment's *Design Guidelines for Drinking-Water Systems* to which the Certificate of Approval was subject and in the location indicated on Schedule "A-1" and shall be of such size as required by the Director as set out in Schedule "D" hereto.

# 5. Sanitary Sewers

Sanitary sewers of a size approved by the Director shall be installed on all streets and easements, etc., as required to adequately service the Plan and adjacent contributory areas. Sewers shall be installed complete with manholes and connected to an adequate outlet as indicated on engineering plans prepared by the Engineer and approved by the City as indicated in Schedule "A-1" and set out on Schedule "D" attached hereto.

- b) Sanitary sewer pipe shall be a minimum nominal diameter of 200mm and shall be manufactured of one of the following materials:
  - P.V.C. plastic meeting the requirements of A.S.T.M. designation D3034, CSA Standard B182.4 and having an S.D.R. of 35 maximum.

- ii) A.B.S. composite wall (Truss Pipe) as manufactured by Armco Canada Limited or an approved equal meeting the requirements A.S.T.M. designation D2680.
- iii) Polyethylene meeting the requirements of A.S.T.M. designation D1248.
- c) Unless otherwise specified, sewer pipe shall be laid in a Class "B" bedding consisting of approved crushed granular material mechanically compacted to a minimum Proctor Density of 95% in 150mm layers under the pipe to a depth of one-third (1/3) the outside diameter, such depth being a minimum of 150mm and a maximum of 300mm (200mm in rock). Like material shall be placed in 150mm layers, similarly compacted, on both sides of the pipe and to a depth of 300mm above the pipe, to the full width of the trench, which, at the top of the pipe, shall not exceed 600mm plus the outside diameter of the pipe. Where conditions warrant, the bedding material under the pipe and alongside the pipe up to the spring-line of the pipe shall be open graded 19mm crushed rock.
- d) Upon completion of base asphalt all sanitary manholes shall be fixed with a Manhole Inflow Dish/Cover manufactured by Cretex Specialty Products or approved equivalent made of High Density Polyethylene (HDPE) Copolymer meeting the requirements of ASTM D-1248 Class A, Category 5, Type III. All Manhole Inflow Dishes shall come with a manufactured strap for removal and an appropriate valve for venting gas and relieving vacuum pressure. Manhole Inflow Dishes shall remain in place and in a proper state of repair until final assumption of the subdivision.

# 6. Storm Sewers

Storm sewers, including manholes, catch basins and connections shall be installed in the locations and of such sizes as indicated within the Land on Schedule "A-1" of engineering plans prepared by the Engineer and approved by the City and set out on Schedule "D" attached hereto. Storm sewers shall be designed in accordance with current design data of the Municipal Works Department and shall properly drain the Land on the said Plan and accommodate the drainage from abutting land and runoff from the roofs of buildings erected in the said Plan as indicated on Schedule "A-1" attached hereto and shall be constructed to an adequate outlet.

Storm sewer pipe shall be PVC or concrete with rubber gasket joints. Bedding shall be Class "B" unless otherwise stipulated, consisting of approved crushed granular material mechanically compacted to a minimum Proctor Density of 95% in 150mm layers under the pipe to a depth of one-third (1/3) the outside

diameter, such depth being a minimum of 150mm and maximum of 300mm. Like material shall be placed in 150mm layers, mechanically compacted, on both sides of the pipe and to a depth of 300mm above the pipe, to the full width of trench, which, at the top of pipe, shall not exceed 600mm plus the outside diameter of the pipe.

# 7. Stormwater Management Facility

The Owner AGREES to implement any and all of the works identified in the Stormwater Management Report that details methods to be used to ensure storm water quality controls in accordance with the Ministry of Environment 'Stormwater Management Planning and Design Manual' (2003), to the satisfaction of the City and Kawartha Region Conservation Authority.

## 8. Service Connections

Service connections for residential properties, as prepared by the Engineer and approved by the City as set out in Schedule "A" and the Typical Service Connection Cross Section, attached hereto, shall be installed by the Owner and shall conform to the following specifications:

# a) Water Service Connections:

Water services shall not be less than 20mm internal diameter and shall be installed to the standards of the Ministry of the Environment's *Design Guidelines* for *Drinking-Water Systems* to which the Certificate of Approval was subject. Service boxes shall be marked by 2 x 4 markers of a minimum length of 1.5m buried to 50% of their length beside said service boxes and have that portion remaining above ground painted fluorescent blue.

## b) Sanitary Sewer Service Connections:

i) Material:

Pipe: P.V.C. plastic or A.B.S. solid wall plastic meeting the requirements of C.S.A. Standard B182.1 and having an S.D.R. of less than 29. The internal diameter shall be not less than 100mm.

Saddles: Cast iron, strap-on type or plastic, solvent-type compatible with the type of pipe being used and complete with stainless steel straps. Alternatively, manufactured tee branches may be used.

Plugs: Metal, compression type or mechanical expansion type providing a leak-proof seal. Caps shall not be used without the prior written approval of the Director.

ii) Installation:

Sanitary sewer services shall be laid with a minimum fall of two (2) percent from property line to main sewer and shall be connected to the main sewer above the flow line by means of a water-tight saddle or a manufactured tee and long bend. All sewer services shall be installed on a line perpendicular to the main sewer. Holes to be made in the main sewer to receive saddles shall be made using a drilling machine specifically designed and manufactured for that purpose.

Sewer service pipe shall be bedded in approved crushed granular material compacted to a depth of 150mm below the pipe and to a height of 300mm above the pipe and to the full width of the trench. All services shall be terminated with a collar and water-tight plug.

## iii) General:

The Owner shall supply the Director, prior to the service connections being assumed by the City, with a list of the locations of sewer service connections at the main sewer and at the street line along with the depths of such connections at the street line.

Such locations shall be listed against Lot numbers to which they apply. Connections at the main sewer shall be measured from the nearest downstream manhole and locations at the street line from the nearest lot corner. All such horizontal measurements shall be to the nearest 100mm.

The location of all sanitary sewer connections shall be marked at the street line with a 2 x 4 marker of sufficient length to extend from the end of the pipe vertically to a minimum of one metre above ground. The portion above ground shall be painted fluorescent green and marked "SAN" in black lettering.

# c) Storm Sewer Service Connections:

## i) Material:

Pipe: P.V.C. plastic or A.B.S. solid wall plastic meeting the requirements of C.S.A. Standard B182.1 and having an S.D.R. of less than 29. The internal diameter shall be not less than -150mmø -.

Saddles: Cast iron, strap-on type or plastic, solvent-type compatible with the type of pipe being used and complete with stainless steel straps. Alternatively, manufactured tee branches may be used.

Plugs: Metal, compression type or mechanical expansion type providing a leak-proof seal. Caps shall not be used without the prior written approval of the Director.

Sump

Pumps: All dwellings constructed in the Plan of Subdivision shall be equipped with a sump pump for foundation drainage. Shop drawings of the sump pump including details of the sump pit complete with check valve and the location of the outlet shall be submitted to the City for review and approval prior to issuance of a Building Permit.

## ii) Installation:

Storm sewer services shall be laid with a minimum fall of one (1) percent from property line to main sewer and shall be connected to the main sewer above the flow line by means of a water-tight saddle or a manufactured tee and long bend. All sewer services shall be installed on a line perpendicular to the main sewer. Holes to be made in the main sewer to receive saddles shall be made using a drilling machine specifically designed and manufactured for that purpose.

Sewer service pipe shall be bedded in approved 3/4" stone material compacted to a depth of 150mm below the pipe and Granular "A" to a height of 300mm above the pipe and to the full width of the trench. All services shall be terminated with a collar and water-tight plug.

The Parties AGREE that until a backflow valve and sump pump system has been installed in the basement of each dwelling in accordance with the approved shop drawings to the satisfaction of the City, the City will withhold the issuing of an Occupancy Permit for such dwelling so as to ensure that the building is protected from the potential harmful surcharging of the storm sewer system.

## i) General:

The Owner shall supply the Director, prior to the storm service connections being assumed by the City, with a list of the locations of storm sewer service connections at the main sewer and at the street line along with the depths of such connections at the street line. Such locations shall be listed against Lot numbers to which they apply. Connections at the main sewer shall be measured from the nearest downstream manhole and locations at the street line from the nearest lot corner. All such horizontal measurements shall be to the nearest 100mm.

The locations of all storm sewer connections shall be marked at the street line with a 2 x 4 marker of sufficient length to extend from the end of the pipe vertically to a minimum of one metre above ground. The portion above ground shall be painted fluorescent green and marked "ST" in black lettering.

# 9. Street Lighting and Electrical Distribution

The Owner shall be responsible for the supply and installation of all street lighting poles, luminaries, brackets, wiring and controls, etc. Equipment and installation shall meet the standards of the City, as revised from time to time. Wiring shall be done to the standards required by Hydro One Networks Inc. and all expenses incurred by Hydro One Networks Inc. and the City for inspection of the street lighting works and the connection of the street lighting works into Hydro One Networks Inc. electrical system shall be borne by the Owner.

Prior to energization of the street light and electrical distribution system the Owner shall contact the Electrical Safety Authority (hereinafter referred to as "ESA") at 1-800-305-7383 and schedule the inspection of the street light and electrical distribution system works, arrange for a copy of the ESA's "Connection Authorization" to be forwarded to the Director and arrange for Hydro One Networks Inc. to provide the Director with 48 hours notification of their intent to energize the street light and electrical distribution system.

The Owner shall ensure that no shrubs or trees are planted closer than one (1) metre from the three sides of any hydro transformer and not within two (2) metres of any door opening to said transformer.

# 10. Pedestrian/Cycling Trail

Not applicable.

## 11. Parkland

The Owner shall pay to the City cash-in-lieu of the dedication of parkland equal to 5% of the appraised value of the Land. Such value shall be determined by an experienced and qualified land appraiser (CRA or AACI) as of the day before draft plan approval was given by the City or the most recent extension of such draft plan approval by the Director of Development Services or his designate. The appraisal report shall accompany the cash-in-lieu payment. The City is not required to accept the appraisal report and reserves the right to peer-review the appraisal report and negotiate the cash-in-lieu payment. Said amount \$41,500 based on the appraisal of the entire draft approved plan dated March 12, 2015.

# 12. Buffering and Fencing Requirements

The owner shall agree in the Subdivision Agreement to install commercial grade black vinyl chain link fence along the rear lot lines of Lots 46 to 64 both inclusive.

## 13. Walkway

Not applicable.

# 14. Canada Post Requirements

The Owner shall be responsible for the supply and installation of Community Mail Boxes (CBMs) within the Plan of Subdivision to the satisfaction of the City and Canada Post in accordance with the following requirements:

- a) The Owner shall meet all financial obligations for the placement of Canada Post infrastructure.
- b) The Owner shall provide, at the Owner's expense, curb depressions at the Community Mailbox location two (2) metres in width and no higher than 25mm.
- c) The Owner shall provide, at the Owner's expense, a paved lay-by at the Community Mailbox location when required by the municipality.
- d) If a grassed boulevard is planned between the curb and the sidewalk where the Community Mailbox is located, the Owner shall install at the Owner's expense, a walkway across the boulevard one (1.0) metre in width and constructed of a material suitable to the City. In addition, the Owner shall ensure that this walkway is accessible by providing a curb depression between the street and the walkway. The depression shall be one (1.0) metre wide and no higher than 25mm.
- e) Canada Post must be contacted prior to implementation for the approval of proposed mailbox locations.
- f) The Owner shall inform all prospective purchasers, through a clause in all Agreements of Purchase and Sale, as to those lots identified for potential Community Mail Box, mini-park and /or locations.

# 15. House Numbers

All house numbers and street addresses within the Plan of Subdivision shall be allocated by the Chief Building Official. A table listing the approved street addresses is provided in Section 21 of Schedule "C". It shall be the responsibility of the Owner to furnish the subsequent purchaser of each Lot and Block with the correct house number and street address.

# 16. Street Signs

All signage and appurtenances shall be installed in accordance with City standards in the location shown on the approved Engineering Drawings as listed in Schedule "A-1" and as outlined in Schedule "D". Signage shall include street name signs, regulatory signs, and warning signs, including signs confirming the roads are not assumed by the City. All signage shall be maintained by the Owner until the assumption by-law for the roadways is passed by the City.

## 17. Driveway Entrances

Driveway entrances for each building Lot must be paved between the curb and sidewalk or between the curb and the street line where no sidewalk exists or will exist. The minimum acceptable depths of granular and asphalt will be as follows:

- Granular "A" 150mm (minimum)
- Surface Hot Mix Asphalt, H.L.-3 or H.L.-3A 50mm compacted depth (minimum).

Cut-down curbing for driveway entrances for each Lot shall be as shown on Schedule "A-1" hereto and shall be on the side of the Lot remote from the water service. In no case shall a driveway or driveway entrance be sited over a water service or a hydro service without the Owner or builder having obtained the prior written permission of the respective utility company and the Director.

The location of any house or building on any Lot is set by the driveway entrance location and width noted on Schedule "A-1" hereto. In order that the house or building be sited in any other manner, the Owner or the builder shall have received a waiver from each of the utility companies that might be affected in any way by such change in siting and shall have agreed with the City to pay all costs suffered by the City or the affected utility companies as a result of such change in siting.

## 18. Boulevards

All boulevards (i.e. all areas between the property line and gravel shoulder and/or curb, if applicable) which are not utilized for sidewalk or driveways shall be properly graded and covered with a minimum of 150mm of topsoil and nursery sod.

Street tree planting shall be in accordance with the Streetscape Plan and shall be completed as each phase is at final grade with sidewalk and sod in place. The boulevard must be completed prior to street trees being planted.

#### 19. Construction Plans

All Public Services required under this Agreement shall be constructed in strict accordance with Construction Plans approved by the Director. No deviation in line, grade, or location of any service shall be made without the prior written approval of the Director.

Prior to the start of construction of any of the Public Services required by this Agreement, the Owner shall supply the Director with a complete set of approved construction drawings in standard hardcopy and digital formats.

## 20. Camera Inspection of Sewers

All sewers shall be video inspected in accordance with the requirements of OPSS – 409 by a qualified pipeline inspection company approved by the Director. The inspection company's written report, including the photographs and/or videos shall be reviewed by the Owner's Consulting Engineer for the purpose of developing proposed corrective action plans for observed defects or deficiencies with the sewer installation. The inspection company's written report, including the photographs and/or videos and the Owner's Consulting Engineer's corrective action plans, if any, shall be submitted to the Director for review and approval prior to commencement of the corrective measures. All completed corrective measures shall be video inspected and approved by the Director prior to assumption of the sewers by the City.

## 21. Addressing

It shall be the responsibility of the Owner to furnish the subsequent purchaser of each Lot with the correct address. The Lots and Blocks in the Plan of Subdivision will have the addressing as shown below:

Addressing for Residential Lots, Stormwater Management Blocks, Park Blocks

Lot on Plan	Address				
1	54 Claxton Crescent				
2	52 Claxton Crescent				
3	50 Claxton Crescent				
4	48 Claxton Crescent				
5	46 Claxton Crescent				
6	44 Claxton Crescent				
7	42 Claxton Crescent				
8	38 Claxton Crescent				
9	36 Claxton Crescent				
10	34 Claxton Crescent				
11	32 Claxton Crescent				
12	30 Claxton Crescent				
13	28 Claxton Crescent				
14	26 Claxton Crescent				
15	24 Claxton Crescent				
16	22 Claxton Crescent				
17	20 Claxton Crescent				
18	18 Claxton Crescent				
19	16 Claxton Crescent				
20	17 Claxton Crescent				
21	19 Claxton Crescent				
22	21 Claxton Crescent				
23	23 Claxton Crescent				

Lot on Plan	Address				
24	25 Claxton Crescent				
25	27 Claxton Crescent				
26	29 Claxton Crescent				
27	31 Claxton Crescent				
28	33 Claxton Crescent				
29	35 Claxton Crescent				
30	37 Claxton Crescent				
31	39 Claxton Crescent				
32	41 Claxton Crescent				
33	154 Springdale Drive				
34	152 Springdale Drive				
35	150 Springdale Drive				
36	148 Springdale Drive				
37	146 Springdale Drive				
38	144 Springdale Drive				
39	142 Springdale Drive				
40	140 Springdale Drive				
41	138 Springdale Drive				
42	136 Springdale Drive				
43	134 Springdale Drive				
44	132 Springdale Drive				
45	130 Springdale Drive				
46	131 Springdale Drive				
47	133 Springdale Drive				
48	135 Springdale Drive				
49	137Springdale Drive				
50	139 Springdale Drive				
51	141 Springdale Drive				
52	143 Springdale Drive				
53	145 Springdale Drive				
54	147 Springdale Drive				
55	149 Springdale Drive				
56	151 Springdale Drive				
57	153 Springdale Drive				
58	155 Springdale Drive 157 Springdale Drive				
59	159 Springdale Drive				
60	161 Springdale Drive				
61	163 Springdale Drive				
62 63	165 Springdale Drive				
64	167 Springdale Drive				
04					

## 22. Requirement for Blasting

Specifics related to the plan must be inserted.

## 23. Dumping of Fill or Debris

The Owner AGREES to neither store nor dump, nor permit to be stored nor dumped, any fill, debris, refuse nor other material, nor to remove nor permit to be removed, any topsoil nor fill from any Land presently owned by or to be conveyed to the City without the written consent of the Director.

## 24. Disposal of Construction Garbage

The Owner AGREES to manage the disposal of all construction garbage and debris from the Land in an orderly and sanitary fashion, at the expense of the Owner.

#### 25. Qualitative and Quantitative Tests

The Owner AGREES that the Director may have qualitative and quantitative tests made of any materials or equipment installed or proposed to be installed on public land. The costs of such tests shall be paid by the Owner.

# 26. Maintenance, Closing and Use of External Roads

The Owner shall, at all times during the term of this Agreement, ensure that all public roads abutting the Land and all public roads used for access to the Land, during any construction on the Land, shall be maintained in a condition equal to that now existing and to the approval of the Director. If damaged, the Owner AGREES to restore immediately, at his expense, such road to a condition equal to that existing at the time of such damage and to the approval of the Director.

The Owner AGREES that no public road shall be closed without the prior written approval of the authority having jurisdiction over such public road.

The Owner AGREES not to use or occupy any untravelled portion of any public road allowance without the prior written approval of the authority having jurisdiction over such public road allowance.

The Owner AGREES that all trucks making delivery to, or taking materials from, the Land shall be covered or loaded so as not to scatter such materials on any public road.

In the event that any mud, dust, refuse, rubbish and/or other litter of any type resulting from the development of the Land is found upon highways outside of the Land, the Owner shall clean up same to the satisfaction of the Director within

twenty-four (24) hours of the Director giving notice to the Owner or his agent. If the Owner has not caused same to be cleaned up within twenty-four (24) hours as aforesaid, it is agreed that the Director may, at its sole option, carry out the required clean-up work at the Owner's expense plus thirty percent (30%) of the total cost thereof for inconvenience caused to the City.

The Owner AGREES that all construction vehicles going to and from the Land shall use routes, if any, designated by the Director.



# SCHEDULE "D" SUMMARY OF ESTIMATED COSTS

	Schedule 'D' Subdivision Agreement					
		Unit	Price (\$)	Quantity	Total Cost (\$)	
1	Site Preparation, Removals and Brosion Control					
	Insurance, Mobilization & Demobilization	LS	\$5,000.00	1.00	\$5,000.00	
	Maintenance of Erosion & sediment Controls	l.s	\$2,500.00	1.00	\$2,500.00	
	Light Duty Silt Fencing (219.110)		\$2,500.00 \$14,00	535	\$7,490.00	
	Heavy Duty Silt Fencing (219.110)	m m	\$20.00	467	\$9,340.00	
	Construction of Mud Mat	m				
		ea	\$5,500.00	1.00	\$5,500.00	
	Clearing and Grubbing	ea	\$35,000.00	1.00	\$35,000.00	
	Siltation Pond	ea	\$4,000.00	1.00	\$4,000.00	
	Construction Signage	ea	\$200.00	1.00	\$200.00	
_	Subtotal: Site Preparation, Removals and Brosion Control				\$69,030.00	
2	Storm					
	050 500 (11 15		2442.22	700	*******	
	250mm s P.V.C. (cb leads)	m	\$140.00	70.9	\$9,926.00	
	300mm s P.V.C.	m	\$160.00	174.4	\$27,904.00	
	375mm g P.V.C.	m	\$230.00	98.8	\$22,724.00	
	450mm g P.V.C.	m	\$240.00	19.2	\$4,608.00	
	525mm s Conc.	m	\$250.00	181.2	\$45,300.00	
	600mm s Conc.	m	\$300.00	220.6	\$66,180.00	
	600mm CSP Culvert	m	\$350.00	25	\$8,750.00	
	1200mm s (OPSD:701.010)	v.m	\$1,200.00	22.7	\$27,240.00	
	1500mm s (OPSD:701.011)	v.m	\$1,800.00	3.3	\$5,940.00	
	600mm ø C atch Basin c/w Frame & Grate (OPSD:705.010/400.020)	ea	\$1,800.00	18	\$32,400.00	
	600mm ø Ditch Inlet Catch Basin olw Frame & Grate (OPSD:705.010/400.120)	ea	\$1,800.00	о	\$5,400.00	
	150mm Storm Service Connection	ea	\$1,100.00	65	\$71,500.00	
	Connect to existing system	ea	\$2,500.00	2	\$5,000.00	
	Clean, Flush and Video Inspection of Storm Sewers	m	\$6.00	765.1	\$4,590.60	
	Subtotal: Storm				\$337,462.60	

3	Sanitary				
	200mm ø P.V.C. 404.020	m	\$175.00	511.6	\$89,530.00
	1200mm ø (701.010)	v.m	\$1,500.00	21	\$31,500.00
	100mm ø Sanitary Service	ea	\$900.00	65	\$58,500.00
	Connect to existing system	ea	\$2,500.00	2	\$5,000.00
	Clean, Flush and Video Inspection of Sewer	m	\$6.00	511.6	\$3,069.60
	Subtotal: Sanitary				\$187,599.60
4	Watermain and Appurtenances				
	150 mm P.V.C. watermain	m	\$120.00	247.5	\$29,700.00
	150 mm Gate Valve	ea	\$1,600.00	2	\$3,200.00
	150×150×150mm Hydrant Set, Valve and Tee	ea	\$5,000.00	2	\$10,000.00
	200 mm P.V.C. watermain	m	\$150.00	385	\$57,750.00
	200 mm Gate Valve	ea	\$2,200.00	4	\$8,800.00
	200x200x150mm Hydrant Set, Valve and Tee	ea	\$5,250.00	3	\$15,750.00
	19 mm Type K Copper Water Service c/w curb stop	ea	\$1,050.00	65	\$68,250.00
	Cut in 300×200mm Tee c/w restoration	ea	\$7,500.00	1	\$7,500.00
	19 mm Test Point By-Pass	ea	\$3,200.00	1	\$3,200.00
	Connect to existing system	ea	\$3,500.00	2	\$7,000.00
	Water, Disinfection and Pressure Testing	ea	\$800.00	1	\$800.00
	Subtotal: Watermain and Appurtenances				\$211,950.00

	I and the second		1 1		Ī
5	Road				
	Regulatory Street Signs	ea	\$350.00	3	\$1,050.00
	Granular 'B' 300mm Depth	m3	\$35.00	1850	\$64,750.00
	Granular 'A' 150mm Depth	m3	\$50.00	790	\$39,500.00
	HL8 Asphalt Binder Course 50mm Depth	m2	\$12.00	5450	\$65,400.00
	HL4 Asphalt Surface course 40mm Depth	t	\$105.00	525	\$55,125.00
	Granular 'A' 150mm Depth (Driveways)	m3	\$50.00	645	\$32,250.00
	HL3 Asphalt (Driveways)	t	\$105.00	430	\$45,150.00
	Storm 150 mm Dia Subdrain Road (OPSD216.021)	m	\$15.00	1165	\$17,475.00
	Curb and Gutter (600.040)	m	\$55.00	1165	\$64,075.00
	1.5m wide Concrete Sidewalk	m	\$80.00	596	\$47,680.00
	1.2m Black Vinyl Chain Link Fencing	m	\$75.00	280	\$21,000.00
	Ditching c/w Sod on 150mm of Topsoil	m	\$105.00	20	\$2,100.00
	Boulevard Sod on 150mm of Topsoil	m²	\$12.00	3600	\$43,200.00
	Street Trees	ea	\$350.00	64	\$22,400.00
	Concrete Mail Box Pad	ea	\$2,500.00	1	\$2,500.00
	Line Painting	l.s	\$1,000.00	1	\$1,000.00
	Electrical Light Standards	ea	\$2,500.00	18	\$45,000.00
	<u> </u>				
	Subtotal: Road				\$569,655.00
					·

6	Legal Fees				
	Miscellaneous Legal Fees	LS	\$5,000.00	1	\$5,000.00
	(associated with review and registration)				
	Subtotal: Legal Fees				\$5,000.00
	Substituti Eugari Coo				<b>+ 0,00 0.00</b>
7	Earthworks				
	Topsoil Strip and Stockpile	m <sup>3</sup>	\$4.32	12900	\$55,728.00
	Earth Excavation and Grading	m <sup>3</sup>	\$5.40	4600	\$24,840.00
	Subtotal: Earthworks				\$80,568.00
	CL4-4-144 4.0. 7.0\				<b>*4 44 4 570 00</b>
	Subtotal (Items 1.0 - 7.0)				\$1,414,573.90
8	Engineering and Contingency				
	5% Contingency				\$70,728.70
	7% Engineering				\$99,020.17
	*Subtotal				\$1,584,322.77
	H.S.T - 13%				\$205,961.96
	T-t-10tti0t-				<b>*4 700 004 70</b>
	Total Construction Costs				\$1,790,284.73
	*DAAP Fee: 3.5% of Subtotal - Pre H.S.T.				\$55,451.30
9	Security				
	Security inclusive of H.S.T.				
	Total of Security				\$1,790,284.73

# **SUMMARY OF ESTIMATED COSTS (continued)**

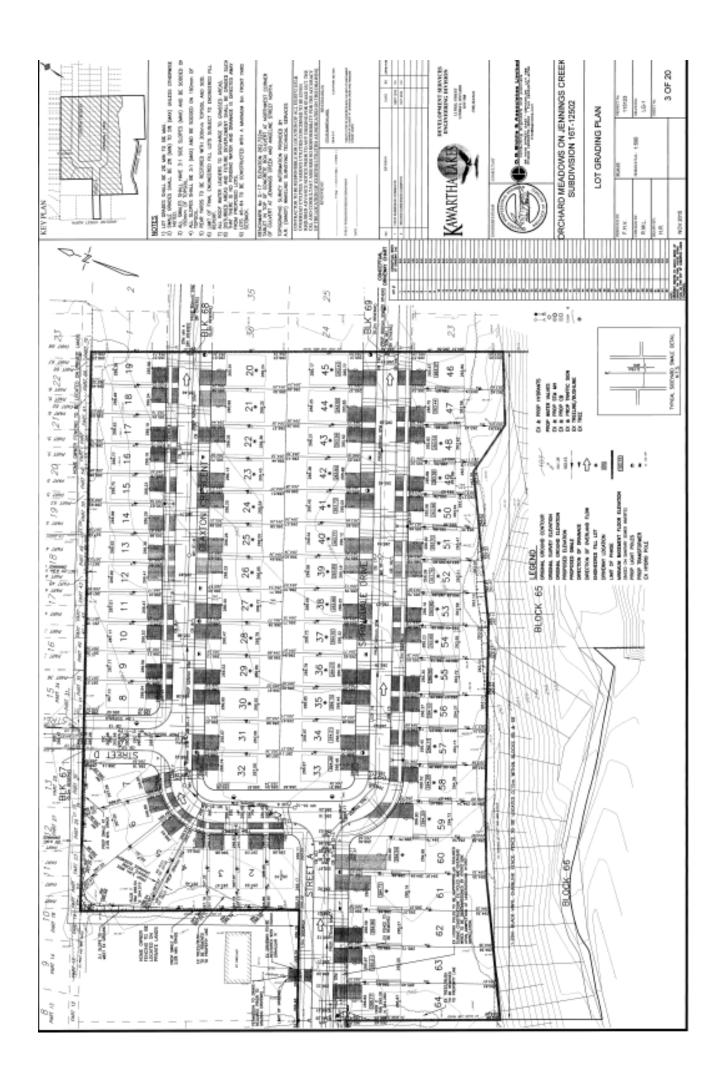
In accordance with Section 9. - Financial Arrangements, the Owner shall pay the Engineering Fee for the post-draft-plan approval development of the subdivision in the amount of 3.5% of the estimated construction value of the Public Services created relative to the subdivision as set out above (exclusive of H.S.T.) As per the Sub-Total cost of all works prior to H.S.T., in accordance with By-law 2007-132. The fee is \$55,451.30. The initial payment of \$\_42,920.98\_, which was comprised of 75% of the fee based on the estimated construction value of \$\_\_\_\_\_\_ per unit, was submitted on April 7, 2016. Therefore the remainder of the fee owed is \$\_12,530.32\_

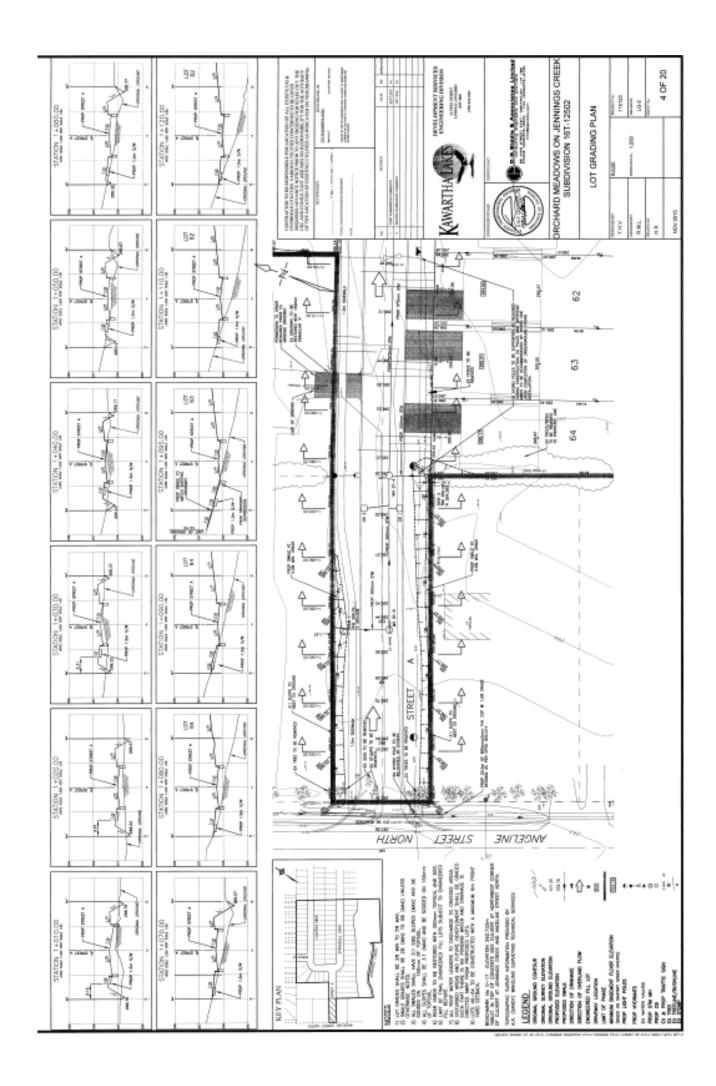
# **SCHEDULE "E"**

# **LOT GRADING PLAN**

The Lot Grading Plans are included in the plans listed in Schedule "A-1" and are on file with the City.







## **SCHEDULE "F"**

# **CONDITIONS OF DRAFT PLAN APPROVAL**

The Corporation of the City of Kawartha Lakes granted draft plan approval on March 3, 2015 and such approval was subject to the following conditions:

## **GENERAL CONDITIONS**

- 1. That this approval applies to the draft plan of subdivision 16T-12502 prepared by DeFreitas Engineering Inc., dated March 10, 2014, which shows a total of 66 single family lots, being Lots 1 to 66 inclusive, Block 67 for open space, Blocks 68, 69 and 70 for 0.3 m. reserves.
- All conditions shall be fulfilled and satisfied, and final approval shall be given
  or this draft plan approval shall lapse after three (3) years from the date the
  Notice of Decision is sent out with respect to this draft approval.
- 3. Prior to the signing of the final plan by the Director, a Subdivision Agreement shall be entered into and executed by the owner and the City to satisfy all financial, legal, and engineering matters, including the design, provision and installation of roads, services, sidewalks, on-street illumination, tree plantings, walkways, daylighting triangles, road signs, traffic signals, stormwater management facilities and drainage works, and all recommendations contained in related technical reports approved by the City.
- The Subdivision Agreement shall include the payment of all applicable development charges in accordance with applicable Development Charges By-law.
- 5. Prior to the signing of the final plan by the Director, the Capital Charge By-law in respect of the North West Trunk Sanitary Sewer project shall be in force and effect. The owner shall agree to pay the entire fee established by the Capital Charge By-law in respect of all the land subject to the final plan, in accordance with a payment schedule comprised of the principal and annual interest, accruing until the total of all fees has been paid.
- The Subdivision Agreement shall contain provisions that the owner shall pay
  in full all financial obligations and/or encumbrances owing to the City
  respecting the subject lands, including property taxes and local improvement
  charges.
- 7. The owner agrees, in writing, to the registration of the Subdivision Agreement against the land to which it applies once the plan of subdivision has been registered.

- 8. The road allowances included in this draft plan shall be shown and dedicated as public highways.
- 9. The streets shall be named to the satisfaction of the City.
- 10. Civic addressing shall be assigned on the basis of lots being subdivided in the future, to the satisfaction of the City, and that the assignment of civic addresses be included in the Subdivision Agreement, either in chart form within the body of the agreement or as a Schedule to the Agreement.
- 11. The owner and the City shall agree in the Subdivision Agreement that:
  - a) No building permit will be issued for any individual lot or block until underground municipal services are installed and operational and the roadway is constructed to base asphalt condition.
  - b) All lots and blocks will be developed in accordance with the approved engineering designs for the subdivision.
  - c) The building permit applicant for each such lot or block shall submit individual lot grading and drainage plans and receive approval from the City prior to the issuance of a building permit.
- 12. The owner shall agree in the Subdivision Agreement to submit to the City, prior to commencing the installation of services, a construction management plan to regulate the routing of construction traffic for all phases of the development through an access from Angeline Street North. Measures to minimize construction mud on the roads as well as road cleaning at the owner's expense will be included in the Subdivision Agreement. The Subdivision Agreement shall specify that the construction management plan will be in force until such time that underground municipal services are installed and operational, the roadway is constructed to base asphalt condition, and all "earthworks" identified in the Schedules to the Subdivision Agreement are completed.
- 13. The schedule to the Subdivision Agreement entitled "Special Warnings and Notices" shall incorporate a notice advising of the existence of the City's Noise By-law and warning that construction activities within the subdivision may be subject to regulation and/or restrictions thereunder.

## **NEW AND EXPANDED PUBLIC ROADS**

- 14. The owner shall convey to the City, at no cost, the land comprising the new public streets, as shown on the draft plan, such land to be free and clear of all encumbrances.
- 15. The owner shall provide for the design and construction of the proposed new streets and any alterations required to existing streets, at no cost to the City.

#### **ROADS AND TRAFFIC**

- 16. The Subdivision Agreement between the owner and the City shall provide that the owner agrees to design and construct, entirely at its expense, the roadways, sidewalks, and all municipal services for the proposed subdivision, and any external improvements adjacent to the proposed subdivision in accordance with all recommendations contained in related technical reports approved by the City.
- 17. That the intersection of Angeline Street North and the road that provides access to the land subject to the plan of subdivision be upgraded, at the owner's expense, to a standard satisfactory to the City.
- 18. The owner shall convey to the City, at no cost, the land comprising the new public streets, day-lighting triangles, road widenings, and 0.3 metre reserves, as shown on the draft plan, such land to be free and clear of all encumbrances. These lands shall be dedicated as public highways.
- 19. Any dead end streets and open sides of road allowances created by this draft plan shall be terminated in 0.3 metre reserves to be conveyed to and held in trust by the City.
- 20. The owner agrees to route all construction traffic from Angeline Street North into the development.
- 21. The Subdivision Agreement shall require the owner to provide an overall traffic lane marking and signage plan for all internal roadways to the City's satisfaction, including any external improvements adjacent to the proposed subdivision identified as being required or recommended in related technical reports approved by the City. The installation of pavement markings and signage, as well as any required modifications to existing pavement markings and signage, shall be at the owner's expense and responsibility.
- 22. The owner shall provide a comprehensive streetscaping plan showing all above-ground utilities, street furniture, street tree planting, and/or boulevard landscaping. The plan shall also illustrate how on-street parking can be accommodated between street furniture and driveway locations.
- 23. That the owner agrees in writing to satisfy all the requirements, financial and otherwise, of the City regarding the provision of roads, installation of services and drainage.
- 24. The owner shall agree in the Subdivision Agreement to install commercial grade black chain link fence along the rear lot lines of Lots 48 to 62 inclusive and Lots 64 to 66 inclusive.
- 25. The requirements to be addressed in the Subdivision Agreement pursuant to Condition 3, above, shall include the following:

- a) that watermains and fire hydrants be approved by the Fire Chief and that the City of Kawartha Lakes Fire Department be satisfied with respect to street signage, fire breaks between structures under construction, and the disposal of construction material, among other things. The Subdivision Agreement shall incorporate all of the requirements of the Fire Department;
- b) the owner be required to construct, entirely at their expense, roadway and municipal services on Street B, C, and D, abutting/adjacent to the subdivision, necessary to provide access and services to the proposed subdivision;
- c) that each of the approved lots will be connected to the City's municipal water and sewage systems, to the satisfaction of the City; and,
- d) that the owner shall satisfy the City and the MOEE that the land is not contaminated and that a copy of the report, be forwarded to the City for review and to the MOEE for approval.
- 26. The owner shall agree in the Subdivision Agreement that development adheres to all recommendations of the Northfield Residential Development Angeline Street Traffic Impact Study and that they shall be fully incorporated into the Plan of Subdivision when the Subdivision Agreement is executed.

# CONVEYANCE OF PUBLIC HIGHWAYS, WALKWAYS AND PARKLAND

27. The owner shall convey to the City, at no cost, Blocks 68, 69 and 70, being 0.3 metre reserves, as shown on the draft plan, such land to be free and clear of all encumbrance and to be held in trust, by the City.

# TEMPORARY TURNAROUNDS

28. In the absence of alternative arrangements satisfactory to the City, the Subdivision Agreement shall require that Lots 20 and 47 be constructed and maintained as temporary roadway connector until such time that the road they abut are extended to the east.

## **PARKLAND**

29. That the owner conveys land in the amount of 5% of the land included in the plan to the City for park purposes pursuant to the provisions of Section 51.1(1) of the Planning Act. Alternatively, the City may, pursuant to subsection 51.1(3) of the Planning Act, accept payment in lieu of the said conveyance. For the purpose of determining the amount of any such payment, the value of the land shall be determined by an accredited

appraiser. The date of this appraisal shall be no later than the day before the date of the notice of decision to grant draft plan approval or the date of the most recent extension pursuant to subsection 51(33) of the Planning Act, to the approval of the draft plan of subdivision. The City is not required to accept the appraisal report and reserves the right to have the appraisal report peer reviewed and to negotiate the cash-in-lieu payment.

## ZONING

- 30. Prior to the signing of the final plan by the Director, the Planning Division shall confirm that any amendment to the Zoning By-law necessary to implement this plan shall be approved and in effect.
- 31. An Ontario Land Surveyor confirms that the proposed lot frontages and areas appearing on the final plan conform to the requirements of the Town of Lindsay Zoning By-law.

#### SITE SERVICING

- 32. The Subdivision Agreement shall provide for the installation of a piped water system, sanitary sewage collection system, and stormwater management system to the satisfaction of the City and furthermore, upon satisfactory final inspection, shall provide for assumption of such systems by the City. The construction and conveyance of the municipal infrastructure shall be at the owner's expense and responsibility.
- 33. The owner agrees that all residential sanitary services shall drain by gravity and not use sump pumps for drainage.
- 34. Prior to the signing of the final plan by the Director, the owner shall obtain an Environmental Compliance Approval (ECA) from the Ministry of the Environment for the municipal sewer works.

## STORMWATER MANAGEMENT

- 35. Prior to the signing of the final plan by the Director and any on-site grading or construction, a stormwater management report in accordance with the appropriate standards shall be submitted to the Kawartha Conservation and the City for their approval. The report should detail the pre and post development stormwater flows for all events up to and including the 100 year stormwater flows.
- 36. Prior to the signing of the final plan by the Director, Kawartha Conservation and the City shall be provided with a detailed erosion and siltation mitigation plan with measures to be used prior to, during and after construction. The said plan shall be complete to the satisfaction of these agencies.

- 37. The Subdivision Agreement shall contain a provision acceptable to Kawartha Conservation and the City that the owner agrees to implement the works referred to in the stormwater management report and the erosion and sedimentation control plan prior to any on-site grading or construction and/or the issuance of building permits.
- 38. Prior to the signing of the final plan by the Director and any on-site grading or construction, Kawartha Conservation and the City shall receive, review and approve reports describing:
  - a) the intended means of conveying stormwater flow from the site, including use of stormwater management techniques which are appropriate and in accordance with accepted practices;
  - the means whereby erosion and sedimentation and their effects will be minimized on the site both during and after construction;
  - c) supporting technical documentation should also be submitted which meets or exceeds standards in the Technical Guidelines Erosion and Sediment Control, February 1989, published by the Ministry of Natural Resources;
  - d) site soil conditions, including grain size distribution profiles; and
  - e) site grading plans.
- 39. The Subdivision Agreement shall contain the following provisions, in wording acceptable to the Kawartha Conservation and the City, wherein the owner agrees:
  - a) before commencing any grading or construction on any lot, to have prepared detailed reports, drawings and site plans acceptable to the City and Kawartha Conservation, which will show:
    - i) the location of all buildings and structures to be erected on the site and all final grades and vegetation; and,
    - ii) the means whereby storm drainage will be accommodated, and the means whereby erosion and siltation will be contained and minimized, both during and after the construction period.
  - to carry out, or cause to be carried out, the works recommended in all reports submitted for approval by approval agencies;
  - c) to erect snow fencing or other suitable barriers prior to initiating any grading or construction on the site to prevent the unauthorized dumping of fill and to keep these barriers in place until all grading and construction on abutting lots and roadways has been completed to the satisfaction of both the City and Kawartha Conservation; and,

- d) that the owner agrees to maintain all stormwater management and erosion and sedimentation control structures operating and in good repair during the construction period, in a manner satisfactory to Kawartha Conservation and the City.
- 40. The owner shall agree in the Subdivision Agreement that development adheres to all recommendations of the Environmental Impact/Natural Heritage Systems Study Final Report, prepared by Genivar Inc., dated March, 2012 and that they shall be fully incorporated into the Plan of Subdivision when the Subdivision Agreement is executed;
- 41. Prior to final approval and any grading taking place, a planting /landscaping plan utilizing local native species for the stormwater management facility be submitted to KRCA for our review and approval;
- 42. Prior to final approval and any grading taking place, an erosion and sediment control plan and report detailing the measures that will be implemented before, during and after construction to minimize soil erosion and sedimentation be prepared to our satisfaction. The report should clearly indicate the measures taken to protect the channel bed and banks of the existing watercourse from the anticipated increase in peak flows and runoff volume from the site as well as appropriate monitoring details.
- 43. Prior to final approval the plan be revised to illustrate a dedicated access/egress route between the road and the erosion hazard allowance identified in the Geotechnical Investigation Report prepared by Genivar Inc. (Project No. 111-22693-00, dated February 2012);

Note: The updated floodline as per the Ops #1 Drain/Jennings Creek Floodplain Mapping Study (June 2014), and the 30 metre watercourse buffer as per the Environmental Impact/Natural Heritage Systems Study Final Report prepared by Genivar Inc. (Project No. 111-22693-00, dated March 2012) should be illustrated on any revised Plan

- 44. That, prior to final approval and any grading taking place, a plan for vegetation (tree) preservation and landscaping/planting be prepared to the satisfaction of the Kawartha Region Conservation Authority. As stated in the Environmental Impact/Natural Heritage Systems Study Final Report prepared by Genivar Inc. (Project No. 111-22693-00, dated March 2012), tree removal should be limited, and where tree removal is required, a compensation plan should be designed;
- 45. That, prior to final approval and any grading taking place, a plan for physical demarcation (e.g., fencing) of the 3 metre wide undisturbed buffer along the

- rear of the proposed lots adjacent to the Jennings Creek Valley system be prepared to the satisfaction of the Kawartha Region Conservation Authority
- 46. That, prior to final approval and any grading taking place, an erosion and sediment control plan and report detailing the measures that will be implemented before, during and after construction to minimize soil erosion and sedimentation be prepared to the satisfaction of the Kawartha Region Conservation Authority;
- 47. That, prior to final approval and any grading taking place, a detailed stormwater management report describing the <u>final design</u> of stormwater controls as per the Conceptual Servicing Report prepared by De Freitas Engineering Inc., (April 2012) be prepared to the satisfaction of the Kawartha Region Conservation Authority accompanied by associated agreement/permission for use of the quality control pond on the neighbouring lands OR that, prior to final approval and any grading taking place, a detailed stormwater management report incorporating alternative measures for stormwater quality control be prepared to the satisfaction of the Kawartha Region Conservation Authority if permission cannot be obtained.
- 48. That, prior to final approval and any grading taking place, a phosphorous assessment identifying pre-development loadings, anticipated post-development loadings, and opportunities for phosphorous reduction (e.g., best management practices for stormwater management) be prepared and submitted to the Kawartha Region Conservation Authority for review. This assessment should endeavour to quantify best efforts in terms of striving to achieve no net increase from pre-development levels;
- 49. That, the Subdivision Agreement contain the following provisions in wording acceptable to the KRCA:
  - a) That the owner agrees to implement all measures identified in the reports/plans referenced in Conditions above. Once deemed satisfactory, these reports/plans should be referenced in the agreement;
  - b) That the owner agrees to implement all of the mitigation measures and recommendations outlined in sections 7.0 and 8.0 of the Environmental Impact/Natural Heritage Systems Study Final Report prepared by Genivar Inc. (Project No. 111-22693, dated March 2012);
  - That the owner agrees to abide by all of the development considerations identified in the Geotechnical Investigation Report

- prepared by Genivar Inc. (Project No. 111-22693-00, dated February 2012);
- d) That the owner agrees to maintain a 30 metre wide undisturbed vegetative buffer adjacent to Jennings Creek;
- e) That the owner agrees to employ all stormwater management, erosion and sediment control structures in a functional manner prior to site disturbance and maintain these structures operating in good repair during and after the construction period, until such time as all disturbed soils surfaces have become stabilized and/or revegetated.
- 50. Prior to final approval and given that the Environmental Impact/Natural Heritage Systems Study has identified the existence of a Butternut tree, an endangered species, approval of this application for draft plan of subdivision is also conditional upon a certified Butternut Health Assessor assessing the Butternut tree and an appropriate course of action be taken, as determined by the Ontario Ministry of Natural Resources and Forestry (MNRF).
- 51. That prior to final approval, lands to be protected from development, including the 30 metre watercourse buffer, 3 metre wide undisturbed buffer along rear lot lines, 6 metre erosion access allowance and associated connection route for access/egress between the road and the erosion access allowance (if applicable), along with any areas required for the protection of the Butternut tree as per direction from the MNRF, be zoned Environmental Protection (EP) Zone or other equally as effective protective designation.
- 52. The Subdivision Agreement contain clauses that future development and/or site alteration proposed within 15 metres of the stable top of bank would require a permit from KRCA.

## **ENVIRONMENTAL CONDITIONS**

- 53. The owner shall pay for all costs associated with the City retaining an acoustical, environmental, hydrogeologist, traffic consultant to peer review all necessary Acoustical, Environmental, Hydrogeological, Traffic Assessment and remedial action plans submitted in support of the development.
- 54. The owner shall pay for all costs associated with the City retaining an acoustical, environmental, hydrogeological, traffic consultant to peer review all necessary Acoustical, EIS, Hydrogeological, Traffic Assessment submitted in support of the development.

- 55. In the event of an impasse between the applicant and the City, the owner shall agree to pay all costs associated with the City retaining a qualified, mutually agreed upon, acoustical, environmental, hydrogeological, traffic consultant for a second peer review of the respective report(s) submitted in support of the development.
- 56. The owner shall submit a Record of Site Conditions (RSC) of the subject land, and written confirmation from a qualified professional that the recommendations of such RSC have been implemented and completed to the satisfaction of the MOEE.

## **EASEMENTS AND AGENCY SPECIFIC CONDITIONS**

- 57. The owner shall co-ordinate the preparation of an overall utility distribution plan to the satisfaction of all affected authorities.
- 58. All easements as may be required for utility and/or drainage purposes shall be granted to the appropriate authority.
- 59. Satisfactory arrangements, financial and otherwise, shall be made with Bell Canada for any Bell underground facilities serving the subdivision.
- 60. The owner agrees in the Subdivision Agreement with the City to grant Bell Canada any easements that may be required for telecommunication purposes.
- 61. The owner shall agree in the Subdivision Agreement, in words satisfactory to Bell Canada, to grant to Bell Canada any easements that may be required for telecommunication services. Easements may be required subject to final servicing decisions. If there are any conflicts with existing Bell Canada facilities or easements, the owner/developer shall be responsible for the relocation of such facilities or easements.
- 62. The owner is hereby advised that prior to commencing any work within the Plan, the owner must confirm that sufficient wire-line communication/telecommunication infrastructure is currently available within the proposed development to provide communication/telecommunication service to the proposed development. In the event that such infrastructure is not available, the owner is hereby advised that the owner may be required to pay for the connection to and/or extension of the existing communication/telecommunication infrastructure. If the owner elects not to pay for such connection to and/or extension of the existing communication / telecommunication infrastructure, the owner shall be required to demonstrate

- to the municipality that sufficient alternative communication/telecommunication facilities are available within the proposed development to enable, at a minimum, the effective delivery of communication/telecommunication services for emergency management services (i.e., 911 Emergency Services).
- 63. Bell Canada will be servicing the SFU and MDU with fibre to the home or suite technology. Access to joint trench will be required.
- 64. Prior to the signing of the final plan by the Director, the owner shall satisfy all requirements, financial and otherwise, of the Hydro One Networks Inc.
- 65. That the owner enters into a Subdivision Servicing Agreement for Electrical Servicing with Hydro One Networks Inc. This Servicing Agreement will specify all the terms, conditions, and financial obligations to facilitate the extension of electrical servicing to these lands. Hydro One may as part of its Electrical System Servicing Agreement, require a type of Development Charge or Systems Capital Contribution Fee towards the provision of system(s) capacities expansion outside of the development but necessary to ensure the integrity of the Company's Power distribution grid.
- 66. The Subdivision Agreement contain the following provision: "The Owner shall grade all boulevards to final pre-topsoil subgrade prior to the installation of the gas lines, and provide the necessary field survey information required for the installation of the gas lines, all to the satisfaction of Enbridge Consumers Gas".
- 67. The Subdivision Agreement shall include wording to the satisfaction of Canada Post Corporation concerning the location of community mailboxes for the purposes of mail delivery.
- 68. The Subdivision Agreement shall contain provisions requiring the owner to provide for the following requirements of Canada Post Corporation:
  - a) Inform all prospective purchasers, through a clause in all Agreements of purchase and sale, as to those lots identified for potential Community Mailbox, mini-park and/or locations;
  - b) Provide, at the owner's expense, curb depressions at the Community Mailbox location 2 metres in width and no higher than 25 mm. Poured pad specifications as per municipal sidewalk requirements;
  - c) Provide, at the owner's expense, a paved lay-by at the Community Mailbox location when required by the municipality;

- d) Provide for appropriate signage identifying temporary community mailbox locations and that they may ultimately be moved to another location; and,
- e) If a grassed boulevard is planned between the curb and the sidewalk where the Community Mailbox is located, install at the owner's expense, a walkway across the boulevard. The walkway is to be 1.0 metres in width and constructed of a material suitable to the municipality (e.g. interlock, asphalt, concrete, etc.). In addition, the developer shall ensure, by forming or cutting the curb, that this walkway is handicapped accessible by providing a curb depression between the street and the walkway. This depression should be 1.0 metres wide and no higher than 25 mm.
- 69. Prior to the signing of the final plan by the Director, the owner shall carry out a cultural heritage resource assessment of the subject property and mitigate, through avoidance or documentation, adverse impacts to any significant, cultural heritage resources found to the satisfaction of the Ministry of Culture, Tourism and Sport. No demolition, grading or other soil disturbances shall take place on the subject property prior to the Ministry of Culture, Tourism and Sport confirming to the City that all heritage resource concerns have met licensing and resource conservation requirements.
- 70. The owner shall carry out an Archeological Assessment of the subject property and mitigate, through preservation or resource removal and documentation, adverse impacts to any significant archeological resources found. No grading, related to preparation of the site for the draft plan of subdivision, shall take place on the subject property prior to the approval authority and the Ministry of Culture, Tourism, and Sport confirming that all archeological resource concerns have met licensing and resource conservation requirements.

## **SPECIAL CONDITIONS**

71. The owner shall provide a copy of an executed agreement with the owner of the adjacent lands subject to Draft Plan 16T-08501, known as Woods of Jennings Creek (the "WJC Lands"), which provides for the sharing of costs and construction of infrastructure on the WJC Lands required to provide storm water and sanitary services for the subject property.

# **CLEARANCE CONDITIONS**

72. That prior to the signing of the final plan by the Director, Development Services shall confirm that conditions 1 to 24 inclusive, 25 b) and d), 26 to 28 inclusive, 30, 31, 35 to 39 inclusive, 53 to 58 inclusive, and 71 have been satisfied.

- 73. That prior to the signing of the final plan by the Director, the owner shall provide to the Planning Division a clearance letter from the City's Public Works Division indicating how conditions 25 c) and 32 to 34 inclusive have been satisfied.
- 74. That prior to the signing of the final plan by the Director, the owner shall provide to the Planning Division a clearance letter from the Community Services Division indicating how condition 29 has been satisfied.
- 75. That prior to the signing of the final plan by the Director, the owner shall provide to the Planning Division a clearance letter from the City's Emergency Services Division indicating how condition 25 a) has been satisfied.
- 76. That prior to the signing of the final plan by the Director, the owner shall provide to the Planning Division a clearance letter from the Kawartha Conservation indicating how conditions 35 to 52 inclusive have been satisfied.
- 77. That prior to the signing of the final plan by the Director, the owner shall provide to the Planning Division a clearance letter from Bell Canada indicating how conditions 59 to 63 inclusive have been satisfied.
- 78. That prior to the signing of the final plan by the Director, the owner shall provide to the Planning Division a clearance letter from Hydro One Networks Inc. indicating how conditions 64 and 65 have been satisfied.
- 79. That prior to the signing of the final plan by the Director, the owner shall provide to the Planning Division a clearance letter from Consumer Gas indicating how condition 66 has been satisfied.
- 80. That prior to the signing of the final plan by the Director, the owner shall provide to the Planning Division a clearance letter from the Canada Post Corporation indicating how conditions 67 and 68 have been satisfied.
- 81. That prior to the signing of the final plan by the Director, the owner shall provide to the Planning Division a clearance letter from the Ministry of Culture, Tourism & Sport indicating how conditions 69 and 70 have been satisfied.
- 82. That subsequent to the execution of the Subdivision Agreement by the Owner and prior to the signing of the final plan by the Director, the City Treasurer shall confirm in writing to the Director that all financial obligations and payments to the City, as set out in the Subdivision Agreement, in accordance with Condition 3, have been satisfied including, but not limited to:

- a) all applicable Development Charge payments in accordance with the requirements of all applicable Development Charge By-laws,
- b) all applicable Capital Charge payments in accordance with the requirements of all applicable Capital Charge By-laws,
- c) all applicable Local Improvement payments in accordance with the requirements of all applicable Local Improvement By-laws,
- all applicable fees payable in accordance with the requirements of all applicable municipal by-laws, including fee by-laws,
- e) the form and amount of the securities that the owner is required to have posted to secure its obligations under the Subdivision Agreement, including the identification of any reduction in such securities that has already been incorporated into the Subdivision Agreement,
- f) where there has been such a reduction in such securities, a Statutory Declaration submitted on behalf of the Owner confirming payment of all accounts for material, labour and equipment employed in the installation of the services on whose completion such reduction has been computed and applied, and
- g) any financial obligations with which the owner's compliance has been deferred or from which the owner has been exempted pursuant to the terms of the Subdivision Agreement.

It is acknowledged that prior to the signing of the final plan by the Director, a copy of the Subdivision Agreement will be forwarded to Planning Committee for endorsement which will include a Planning Report along with the financial reporting as outlined above.

## **SCHEDULE "G"**

## **SPECIAL WARNINGS AND NOTICES**

#### 1. General

The Owner shall ensure that the following Special Warnings and Notices are included in <u>all</u> Agreements of Purchase and Sale for the Lots and Blocks noted below and further that said Agreements shall require all subsequent Agreements of Purchase and Sale to contain same. The Owner undertakes to deliver forthwith to all prospective purchasers who have executed Agreements of Purchase and Sale notices in substantially the same form as below and further to use his best efforts to obtain acknowledgements executed by the said prospective purchasers on or before sale or transfer of any Lot to the purchaser. All Agreements of Purchase and Sale shall include information which satisfies Subsection 59(4) of the Development Charges Act (1997). In addition, prospective purchasers of Lots are also hereby warned as follows:

# a) Warning - Sump Pump and Backflow Valves

The Purchaser/Grantee acknowledges that their dwelling contains a sump pump and back flow valve that discharges into a storm sewer service. The Purchaser/Grantee acknowledges and agrees that revising, modifying or failure to maintain these facilities will increase the risk of flooding of the basement. For further information contact:

City of Kawartha Lakes
Building Division
180 Kent Street West
Lindsay, Ontario, K9V 2Y6

## b) Warning - Occupancy

Occupancy of any dwelling within this Subdivision is illegal unless an Occupancy Inspection has been conducted by the Chief Building Official or by a Building Inspector employed by the City. For further information contact:

City of Kawartha Lakes
Building Division
180 Kent Street West
Lindsay, Ontario, K9V 2Y6

## b) Warning Development Charges

- i) Purchasers should be aware that this Plan of Subdivision is subject to the provisions of the Development Charges Act, as amended and By-law No. 2015-224 as amended.
- ii) Purchasers should also be aware that the City may refuse the issuance of Building Permits for any dwelling for which the Development Charge has not been paid. In addition, the City may add unpaid Development Charges to the tax roll for the property and may collect such amounts as taxes.

## c) Notice - Noise By-Law

The Purchaser should be aware that construction activities within the subdivision may be subject to regulation and /or restrictions under the City of Kawartha Lakes Noise By-Law 2005-025, as amended.

## d) Notice - Future Development - Surrounding

The Purchaser should be aware that surrounding land to the Plan of Subdivision may be rezoned to allow for future development.

# e) Notice - Rear Lot Catchbasins and Swales

The owners of any Lot or Block which has a drainage swale or swales, a catchbasin, or any other drainage works (hereinafter called "works") located thereon shall be solely responsible for the ordinary and proper operation of the works and shall be solely responsible for any and all damages or injuries which may arise from the negligent failure to do so.

The Purchaser/Grantee acknowledges that rear and side yard drainage swales cannot be altered save and except at the direction of the City. The Purchaser/Grantee acknowledges that side or rear yard Lot swales, and/or rear yard catchbasins and/or associated storm sewer connections will exist on their Lot and will accept drainage from swales on adjacent Lots.

The Purchaser/Grantee of Lots 4 to 5 both inclusive, on Schedule "A-1" acknowledge that a rear yard catchbasin and associated storm sewer connection will exist on their Lot.

#### f) Notice - Fencing

The Purchaser/Grantee acknowledges that he or she is aware that, a black vinyl chain link fence shall be installed along the rear lot lines of Lots 46 through 64, both inclusive, as identified on Schedule "A", and agrees that they are responsible for the maintenance/replacement of this fence.

## g) Warning - Assumption of Municipal Services

The Purchaser/Grantee is hereby advised that a considerable period of time may elapse before the municipal services are eligible for assumption under Municipal By-law. The Purchaser/Grantee is further advised that until Assumption of the Subdivision, the Owner is responsible for the maintenance of all Municipal Works that would otherwise be the responsibility of the City.

# h) Warning - Lot Grading and Landscaping

The Purchaser/Grantee is hereby advised that construction of above and below ground pools, landscaping, construction of fencing, sheds and other structures, including decks, etc., will not be permitted until an Occupancy Inspection has been conducted by the City and the subdivision lot grading has been certified by the Consulting Engineering and accepted by the City. The purchaser/grantee will be wholly responsible for the removal and any costs associated with removing any of the above listed construction activities.

## i) Warning - Agricultural Land

The Purchaser/Grantee of any Lot or Block acknowledges that he or she is aware of the existence of farming operations nearby and will not object, complain or seek legal action against such nuisances as noise and odour resulting from normal farming practices.

# j) Warning – Mailbox Locations

The Purchaser/Grantee of any Lot or Block is advised that the mail will be delivered to community mailboxes within the Plan of Subdivision. The location of the community mailboxes and/or mini-park(s) is subject to the approval of Canada Post and the City. A community mailbox will be located on the north side of Springdale Drive, adjacent to Lot 1 and on the east side of Maloney Street, adjacent to Lot 8, in accordance with the Composite Utility Plan.

## k) Warning - Parking on Internal Streets

The Purchaser/Grantee of any Lot or Block is advised that all Lots and Blocks, and all streets in the Subdivision will be subject to the Municipal By-laws. *Inter alia*, the Municipal By-laws may limit the time parked on Municipal streets.

# Warning – Tree Preservation Zone Specifics to the plan are to be inserted.

- m) Warning Acoustic Barriers

  Specifics to the plan are to be inserted.
- n) **Warning Hydrogeological Report Specifics to the plan are to be inserted.**

# o) Warning – Streetlights

Specifics to the plan are to be inserted if rural development with no streetlights.

# p) Warning - Driveway Widths

The Purchaser/Grantee of any Lot or Block is advised that driveway widths are set by the entrance location and dimensions noted on Schedule A-1 of the subdivision agreement. The purchaser/grantee will be wholly responsible for the reinstating the approved driveway width if any changes are made and not approved in advance by the City of Kawartha Lakes.

## q) Warning - Site Alteration

The Purchaser/Grantee of any Lot or Block is advised that that future development and/or site alteration proposed within 15 metres of the stable top of bank will require a permit from KRCA.

# **SCHEDULE "H"**

# **COMPOSITE UTILITY PLAN**

Consultant, Project Number, Drawing Title and Number, and Date to be inserted.

